BURLINGTON – GRAHAM METROPOLITAN PLANNING ORGANIZATION TRANSPORTATION ADVISORY COMMITTEE

TUESDAY AUGUST 17, 2021 5:30PM Via Zoom

Join Zoom Meeting

https://us06web.zoom.us/j/82454193447?pwd=UThFSzVDT0dSUDh3TzM5R0ZzUkVOZz09

Meeting ID: 824 5419 3447 Passcode: 485959

Dial by your location +1 301 715 8592 US Meeting ID: 824 5419 3447 Passcode: 485959

AGENDA

Any member of the general public who wishes to make public comment should send an email to wmallette@burlingtonnc.gov or (336) 513-5418 by Friday, August 13, 2021, 3:00 p.m. to receive the meeting login information or to have their comments read during the public comment portion of the meeting.

1) Call to Order and Determination of Quorum

Chairman

- Welcome and Introductions
- Roll Call Attendance
- Changes to Agenda / Add On Items
- Speakers from the Floor 3 minutes per speaker
- NC Ethics Statement for TAC members

2) Approval of Minutes from May 18 and June 15, 2021 Meetings

Chairman

3) NC Moves 2050 Resiliency Element

Nastasha Earle-Young

<u>INFORMATION</u>: NCDOT now requires MPOs to include a discussion of resiliency planning in their transportation planning documents as severe environmental hazards and weather events pose a threat to mobility and accessibility. Studies have shown that flooding poses safety risks and causes travel time delays. NCDOT staff will also discuss potential funding to assist communities to conduct risk assessments.

RECOMMENDATION/ACTION: 1) Receive information and discuss.

4) NCDOT Draft CTP Update

Daryl Vreeland

INFORMATION: NCDOT requested the BGMPO review of draft CTP maps and project lists. NCDOT staff will present an update of the data collection efforts and project schedule revisions.

RECOMMENDATION/ACTION: 1) Receive information and discuss.

5) FY 2020-2025 TIP Amendments

Blake Cashmore

<u>INFORMATION</u>: The BGMPO Transportation Improvement Program (TIP) consists of projects included in the NCDOT 2020 – 2029 State Transportation Improvement Program (STIP). The BGMPO TIP needs amendment to align with recent STIP project schedule changes or programming.

RECOMMENDATION/ACTION: 1) Receive information and discuss; 2) TAC approval of the July and August 2021 TIP amendments by resolution.

- 6) NCDOT BOT Update

 7) FHWA Update

 8) NCDOT TPD Update

 9) NCDOT Division Engineer Report

 10) Other Business

 Mike Fox

 Suzette Morales

 Daryl Vreeland

 Stephen Robinson

 Wannetta Mallette
 - MPO Staff Reports and Updates
 - Questions and Updates from TAC Members
 - Next Meeting Scheduled October 19, 2021

ACCESS TO INFORMATION:

ALL MPO DOCUMENTS AND DATA CAN BE PROVIDED IN ALTERNATIVE FORMAT UPON REQUEST PLEASE CONTACT THE MPO OFFICE FOR ADDITIONAL ASSISTANCE AND INFORMATION 336-513-5418

ACCESO A INFORMACION

TODOS LOS DOCUMENTOS Y DATOS DE MPO SE PUEDEN PROPORCIONAR EN FORMATOS ALTERNOS A PETICION POR FAVOR COMUNIQUESE CON LA OFICINA DE MPO PARA INFORMACION E ASISTENCIA ADICIONAL 336-513-5418

It is the policy of the Burlington Graham Metropolitan Planning Organization to ensure that no person shall, on the ground of race, color, sex, age, national origin, or disability, be excluded from participation in, be denied the benefits of, or be otherwise subjected to discrimination under any program or activity as provided by Title VI of the Civil Rights Act of 1964, the Civil Rights Restoration Act of 1987, and any other related non-discrimination Civil Rights laws and authorities.

BURLINGTON – GRAHAM METROPOLITAN PLANNING ORGANIZATION TRANSPORTATION ADVISORY COMMITTEE

TUESDAY MAY 18, 2021 The meeting held remotely via Zoom

MEETING MINUTES

MEMBERS PRESENT

Leonard Williams, Gibsonville (Chair)

Jim Butler, Burlington Monti Allison, Elon Ed Hooks, Mebane

Mary Beth Murphy, Guilford County

Mike Fox, NCDOT - BOT

Wright Archer, NCDOT - Division 7

Melody Wiggins, Graham

OTHERS PRESENT

Yvonne Maizland, Gibsonville

Cy Stober, Mebane

Peter Murphy, ACTA Mike Nunn, Burlington

D D C + El

Pam DeSoto, Elon

Ashley Ownbey, Mebane

Jim Sykes, Alamance County

NCDOT STAFF PRESENT

Stephen Robinson, Division 7

Daryl Vreeland, TPD

FHWA STAFF PRESENT

Suzette Morales

BGMPO STAFF PRESENT

Wannetta Mallette Blake Cashmore

Call to Order

Chair Leonard Williams called the May 18, 2021 TAC meeting to order at 5:35 p.m. and welcomed all members and guests. Introductions were made by the newest TAC members Mr. Wright Archer - Division 7 Engineer, Ms. Mary Beth Murphy - Guilford County Commissioner and Ms. Yvonne Maizland - Town of Gibsonville Alderman. Ms. Wannetta Mallette then conducted the membership roll call and determined a quorum.

Chair Williams requested a motion to approve the draft agenda. Mr. Mike Fox made the motion to approve the agenda, seconded by Mr. Ed Hooks. The motion carried by unanimous voice vote. The NC Ethics Statement for TAC members was read and no known conflicts of interest were identified. Chair Williams recognized those wanting to make public comments.

Approval of Minutes from March 23, 2021 TAC Meeting

Chair Williams requested a motion to approve the March 23, 2021 meeting minutes. Ms. Mary

Beth Murphy made the motion and Mr. Jim Butler seconded the motion. The motion to approve the March 23, 2021 meeting minutes carried by unanimous voice vote.

Haggard Avenue Corridor Plan - Phase I

Ms. Pam DeSoto presented the Haggard Avenue Phase I Corridor Plan. She identified Haggard Avenue as one of the priority areas in the 2019 Town of Elon's Comprehensive Plan. The study was funded by a \$40,000 Special Studies planning grant through the Burlington-Graham BGMPO Unified Planning Work Program (UPWP) and a \$10,000 local match by the Town of Elon. The town selected SEPI, Incorporated (SEPI) to conduct the study. Ms. DeSoto explained the importance of the Haggard Avenue as a vital east-west corridor serving the Towns of Elon, Gibsonville, Burlington and Elon University. The currently corridor has no bike facilities and sporadic sidewalks. The purpose of the study is to meet future mobility demands of the Town and those called for in the University's Master Plan to develop an improved roadway design and reduce the number of pedestrian, bicycle and vehicle conflicts.

An extensive public engagement process was implemented that included hosting two public meetings and developing a steering committee comprised of NCDOT, MPO, Elon University staff, local bike and ped advocates, and local jurisdictions' representatives. SEPI identified two-character areas—Campus Scale and Suburban Highway—which influenced plan recommendations and schematic designs. Ms. DeSoto described the schematic (conceptual) design recommendations as including a median for most of the corridor, realignment of N. Oak Avenue, and possible addition of roundabouts. Ms. DeSoto also highlighted a potential framework for a Corridor Overlay District created by SEPI that would guide development of Haggard Avenue bike and ped improvements. Ms. DeSoto closed her presentation by thanking the TAC for their support and stating the town Board approved the Phase I study and proceeding with the development of the Phase II and III studies.

_

Mr. Jim Sykes asked if the University would close Haggard Avenue from Williamson to Oak and the timing of improvements to the project area waterlines. Ms. DeSoto responded the entire corridor is maintained by the Town of Elon and the waterline is currently being budgeted as a priority. Mr. Sykes also questioned the environmental impacts, preliminary cost estimates and project's cost benefit. Ms. DeSoto said the project will benefit the city as a whole and how it would enhance the Town of Elon. Ms. DeSoto explained the importance of the corridor to the town and improvements will enhance safety.

Mr. Fox recommended Mr. Sykes consult with the Town of Elon representatives as the presentation was for TAC information only. Mr. Sykes requested a meeting with Mr. Fox and Mr. Fox accepted the offer. There were no further questions. The TAC thanked Ms. DeSoto for her presentation.

Lowe's Boulevard Corridor Plan

Mr. Stober thanked the TAC for their support and provided an overview of the Lowe's Boulevard Corridor Plan for information and introduced Ms. Ashley Ownbey as the Project Manager. Ms. Ownbey said the study was conducted by Ramey Kemp & Associates. The

extension of Lowe's Boulevard is identified in both the Mebane Comprehensive Transportation Plan and the BGMPO 2045 Metropolitan Transportation Plan. Ms. Ownbey described the project study area. The project purpose is to reduce congestion at the Trollingwood-Hawfields Road and NC 119 intersection. Ms. Ownbey said the City of Mebane expects considerable growth and development pressures within the project area as NC Commerce Park continues to expand. Public engagement began in December 2020 and included mailings to owners and tenants, announcements at city meetings, and social media posts. All public engagement efforts were completed in accordance with Title VI guidance. Conceptual designs were developed and presented to the public and planning board. In early March, the Mebane City Council unanimously approved a phased version of Concept 1A. Ms. Ownbey described the concept features as including a two-lane median-divided road with a 5' sidewalk on one side and 10' multi-use path on the other.

Mr. Stober reiterated that the need for the Lowe's Boulevard extension as alleviating north/south congestion in the area by providing another east/west connection. He again thanked the TAC for their support and requested approval of the plan. There being no questions, Chair Williams requested the motion. Mr. Hooks made a motion to approve the Lowe's Boulevard Corridor Plan improvements as an amendment to the BGMPO Comprehensive Transportation Plan. Mr. Fox seconded the motion, and the motion was approved by unanimous voice vote.

NCDOT Draft CTP Maps and Project Lists

Ms. Mallette said draft CTP maps and project lists were emailed to the TAC and requested members review their projects against NCDOT's Complete Streets guidance and provide comments by June 30th. The draft CTP will be released for public comment at the August TAC meeting with a tentative BGMPO adoption date of October 2021. There was no further discussion.

Agency Reports and Updates

NCDOT-BOT: Mr. Fox announced that the Board agreed to host hybrid in-person and virtual meetings. NCDOT is strongly encouraging all employees to get vaccinated, practice social distancing and wear masks. NCDOT finances were looking strong as the state continues to rebound from the impacts of Covid.

FHWA: No updates.

NCDOT-TPD: Updates included in agenda packets.

NCDOT-Division 7: Mr. Stephen Robinson presented the Division Engineer Report and highlighted the work that began on Mebane Oaks Road. Mr. Archer met with the contractor and utility relocations and temporary signal installation will occur over the next few weeks. Mr. Robinson ended his report by stating that the bridge replacement on Huffman Mill Road south of I-40 is underway and the public to be aware of lane closures.

BGMPO:

Highway Safety Plan - The BGMPO and NCDOT are still in the process of revising the Highway Safety Plan Scope of Work. The project start is anticipated for August 2021.

P6.0 - Staff is completing P6.0 data review that includes Complete Street and Purpose and Needs forms. Ms. Mallette requested TAC members review their Complete Streets forms included with their submittal packages and forward the BGMPO any revisions. SPOT 6.0 scores will be released late summer or early fall.

TIP amendments – In accordance with the Public Involvement Plan, the BGMPO will approve TIP amendments as-needed by virtual meetings when approval is needed during non-meeting months.

Adjournment

The TAC requested the August meeting be held in-person. Ms. Mallette said it would be dependent upon the City of Burlington's protocol. Mr. Hooks, Mr. Fox and Chair Williams suggested meeting locations within their jurisdictions. There being no further business, Mr. Fox made the motion to adjourn, seconded by Mr. Hooks. Chair Williams adjourned the meeting at 6:33 p.m. The next TAC meeting was scheduled on <u>August 17, 2021</u>.

BURLINGTON – GRAHAM METROPOLITAN PLANNING ORGANIZATION TRANSPORTATION ADVISORY COMMITTEE

TUESDAY JUNE 15, 2021 The meeting held remotely via Zoom

MEETING MINUTES

MEMBERS PRESENT

Leonard Williams, Gibsonville (Chair)

Bob Ward, Burlington (Vice Chair)

Jim Butler, Burlington

Ed Hooks, Mebane

Ken Jacobs, Whitsett

Melody Wiggins, Graham

Jennifer Talley, Graham (Alternate)

Mike Fox, NCDOT BOT

Steve Carter, Alamance County

Wright Archer, Division 7

NCDOT STAFF PRESENT

Stephen Robinson, NCDOT Division 7

Daryl Vreeland, TPD

FHWA STAFF PRESENT

Suzette Morales

BGMPO STAFF PRESENT

Wannetta Mallette Blake Cashmore

Call to Order

Chair Leonard Williams called the June 15, 2021 TAC meeting to order at 5:31 p.m. and welcomed all members and guests. Ms. Wannetta Mallette conducted roll call of members and determined a quorum.

Chair Williams requested a motion to approve the draft agenda. Mr. Mike Fox made the motion to approve the agenda, seconded by Mr. Jim Butler. The motion carried by unanimous voice vote. The NC Ethics Statement for TAC members was read and no known conflicts of interest were identified. Chair Williams recognized those wanting to make public comments. No public comments were made. Ms. Mallette said the minutes from the May and June meetings will be presented at the August meeting for approval.

FFY21 American Rescue Plan Act and FFY22 Section 5307 Suballocation

Ms. Mallette provided an overview of the American Rescue Plan (ARP) Act and Section 5307 formula funding for regional transit agency BGMPO suballocations included in the TAC agenda packets. She said NCDOT and the FTA approved the suballocation schedule as presented and Mr. Peter Murphy, ACTA Executive Director, voiced concern and opposition to the ARP suballocation methodology as ACTA would lose funding. Mr. Murphy preferred that the exact percentages used in the fund suballocations. Ms. Mallette added that NCDOT recommended corrective measures for future suballocations. Ms. Mallette concluded by

requesting the TAC approved the BFGMPO FY 21 ARP Act and FY22 Section 5307 Formula Fund suballocations.

Mr. Peter Murphy introduced himself and explained that ACTA disagreed with the MPO's inconsistent manner in developing the suballocations. The MPO used exact amounts in previous years and as a result of rounding, resulted in ACTA losing revenue. Mr. Murphy requested the MPO use exact amounts in the future as the suballocations were already approved by the FTA for FY22. Their being no further comments, the TAC recommended the MPO implement NCDOT's corrective measures. The Chair called for a motion to approve the FY 22 ARP Act and Section 5307 Formula Funding allocations. Mr. Ed Hooks made the motion, seconded by Mr. Bob Ward. The motion carried by unanimous voice vote.

FY 2020 - 2025 TIP Amendments

Ms. Mallette provided an overview of recent TIP amendments. The amended projects include the addition of two CMAQ projects and scope and schedule changes to W-5807B, a Boone Station Road pedestrian safety improvement project. Ms. Mallette requested TAC approval of the June TIP amendments. Chair Williams called for motion to approve the June TIP amendments by resolution. Mr. Carter made the motion to approve, seconded by Mr. Hooks. The motion carried by unanimous voice vote.

Agency Reports and Updates

Ms. Mallette reminded the TAC of the June 30 deadline to submit their CTP comments to NCDOT-TPD.

Adjournment

Ms. Mallette said she is working with the Chair to identify in-person locations for the August meeting. Mr. Fox suggested meeting at the Division office. Mr. Carter recommended the Lofts at Haw River. Chair Williams recommended the Gibsonville Recreational Center. Ms. Mallette cautioned the TAC that the MPO will have to adhere to current Covid protocols. There being no further business, Chair Williams called for a motion to adjourn. Mr. Hooks made the motion and the meeting adjourned at 6:10 p.m. The next meeting was scheduled on <u>August</u> 17, 2021.



NORTH CAROLINA

Department of Transportation



















Transportation Resiliency

Background

Extreme Events

Hurricanes, prolonged flooding, increased maintenance/asset repairs

- 2018 Florence
- 2016 Matthew
- · Other isolated, intense storms

2015-Present

Federal Response

- FAST Act
- FHWA Emergency Relief Funds
- Vulnerability and Adaptation
- Resiliency considerations in long range plans
- Toolkits, training, peer exchanges (e.g., RAMCAPs Colorado procedure document)
- USACE Flood Risk Feasibility Studies on Tar Pamlico, Neuse, and Lumber River Basins

State Response

- EO80
- NC Climate Change Interagency Council
- ZEV Plan
- NC Climate Risk and Resiliency Plan
- NC Moves 2050
- Ongoing Research, Studies

Last Decade

2018-Present

NCDOT's Agency Resiliency Strategy Report

Executive Order 80

 2020 NC Climate Risk Assessment and Resilience Plan tasks us annually to prepare an Agency Resiliency Strategy Report

Money

- The cost for doing nothing is more expensive than the cost of implementing resilient solutions
- NCDOT has already directly or indirectly benefitted from federal funding specifically for resilience projects. Future funding is likely and will favor "shovel worthy" projects
- It is the Department's mission to ensure a safe and resilient system

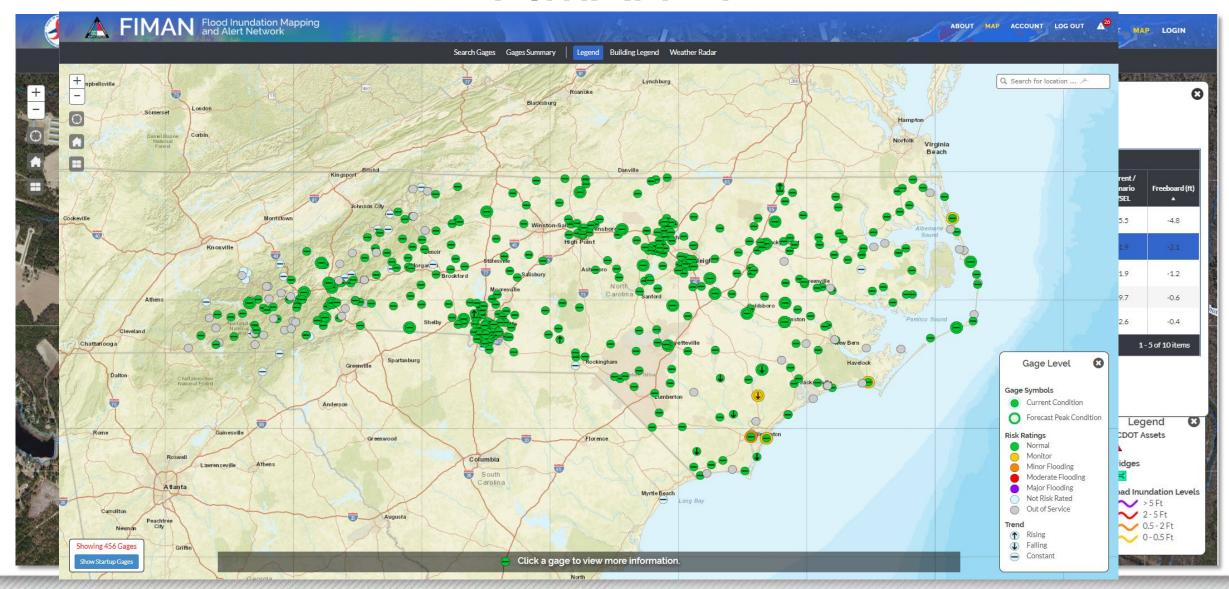
Session Law 2019-251 SB 356

DISASTER RELIEF FUNDS

SECTION 1.7. In addition to any other funds appropriated during the 2019-2020 fiscal year, there is appropriated from the General Fund to the Department of Transportation the sum of thirty-six million dollars (\$36,000,000) to be used as follows:

- (1) \$30,000,000 for current and future activities related to recovery from Hurricane Dorian such as debris removal and repair of highway infrastructure damage.
- (2) \$2,000,000 for the Living Shoreline projects.
- (3) \$2,000,000 to expand the Flood Inundation Mapping Alert Network for Transportation.
- (4) \$2,000,000 for a Flood Risk and Vulnerability Assessment on the Strategic Highway Corridor System.

FIMAN- T



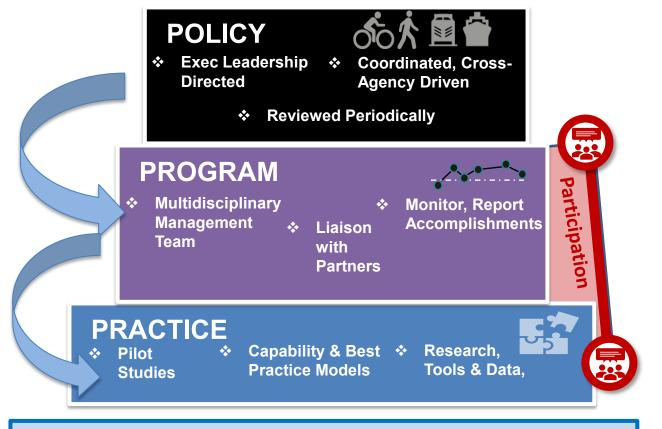
NC Moves 2050 Action

	DEVELOP and Mainstream Risk / Resiliency Practices									
	Action	Lead	Measures							
R2	Identify and prioritize multimodal transportation improvements that	Transportation Planning								
	enhance system performance and reliability.	Division	Development of the state's risk & resiliency plan (a recommended step in							
	 Use U.S. 70 STC as a pilot project to demonstrate capabilities of FHWA sponsored tools such as Vulnerability Assessment Scoring Tool and Hazard Vulnerability Index. Identify criticality criteria and impact of environmental stressors to multimodal infrastructure – highway, rail, air/sea/inland ports and to threatened access points. Identify highest priority multimodal projects that make U.S. 70 more resilient and builds redundancy. Quantify asset and transportation system-based impacts to vulnerable populations 	Kusondra King kbking1@ncdot.gov	R1) will help identify appropriate measures. These can be paired with other required federal performances related to reliability, such as auto and truck travel time reliability on the NHS.							
	 along the corridor. Recommend risk based and benefit/cost scoring calculations to incorporate into latest SPOT process. 									

NC Moves 2050 Action

	DEVELOP and Mainstream Risk / Resiliency Practices								
	Action	Lead	Measures						
R4		Lead	Measures None recommended at this time. Progress for these steps is appropriate to report qualitatively. Development of the state's risk & resiliency plan (a recommended step in R1) may identify specific desired outcomes that could be measured.						
	opportunities between MPO/RPO planning partners and through FHWA sponsored training.								

Strategy Vision, Goals, Objectives



Outcomes: Resiliency incorporated within each phase of transportation – *Planning* → *Maintenance*

Resiliency Strategy

Goals, Objectives

O1: Define the core components of a Policy Framework

O2: Assess the vulnerability and risk of North Carolina's multimodal transportation network.

O3: Identify and develop risk/resiliency efforts across the spectrum of NCDOT activities.

O4: Identify current and future opportunities to more closely coordinate with federal and state agencies and local planning partners

Short Term Strategies

The report outlines 17 short term strategies organized into 7 overarching categories, to be enacted over the next 12 months.

	Awareness and Branding: Raise Resilience Visibility and Awareness
Cross sutting	Awareness and Branding: Build an Agency Resilience Brand
Cross-cutting	Funding: Pursue Funding Opportunities
	Research Participation: Participate in National, State Research
Scoping	Develop Resilience Scoping Guidance
	Conduct Multimodal Vulnerability Assessment in Strategic Transportation Corridor
	Incorporate Resilience Assessments in Long Range Plans (MTPs/CTPs)
	Incorporate Resilience within Integrated Project Delivery (IPD) Update
Dlanning	AVIATION: Address Gaps in Resilience Planning and Standards
Planning	FERRY: Address Gaps in Resilience Planning and Standards for Ferry
	FREIGHT: Address Gaps in Resilience Planning and Standards
	PORTS: Address Gaps in Resilience Planning and Standards
	RAIL: Address Gaps in Resilience Planning and Standards
Design	Incorporate Resilience into Design Guidance
Operations	Incorporate Resilience Analysis for Asset Management
Maintenance	Incorporate Resilient Infrastructure Treatments in Maintenance/Operations
Construction	Apply Adaptive Methods for Construction Processes

Short Term Strategy

STC VULNERABILITY Assessment



PLAN - Conduct Multimodal Analysis

- ❖ Legislative mandate SL 2019-251 SB 356, Section 1.7 (4)
- ❖ Pilot Vulnerability assessment tools VAST, HVI, City Simulator
- Evaluate transportation vulnerability, risk and environmental stressors at large scale corridor level
 - Highway assets (bridge, pavement), ports (air, sea) and rail
 - Critical connections/access (interchanges and gateways) to military bases, tourist destinations
- Incorporate and harness NCDOT tools and data layers
 - Current and predictive flood inundation and probability –
 Bridge Watch, FIMAN-T advanced hydrologic modeling
 - ❖ Involve and engage planning partners along entire corridor
- ❖ Involve and engage planning partners along entire corridor



Short Term Strategy

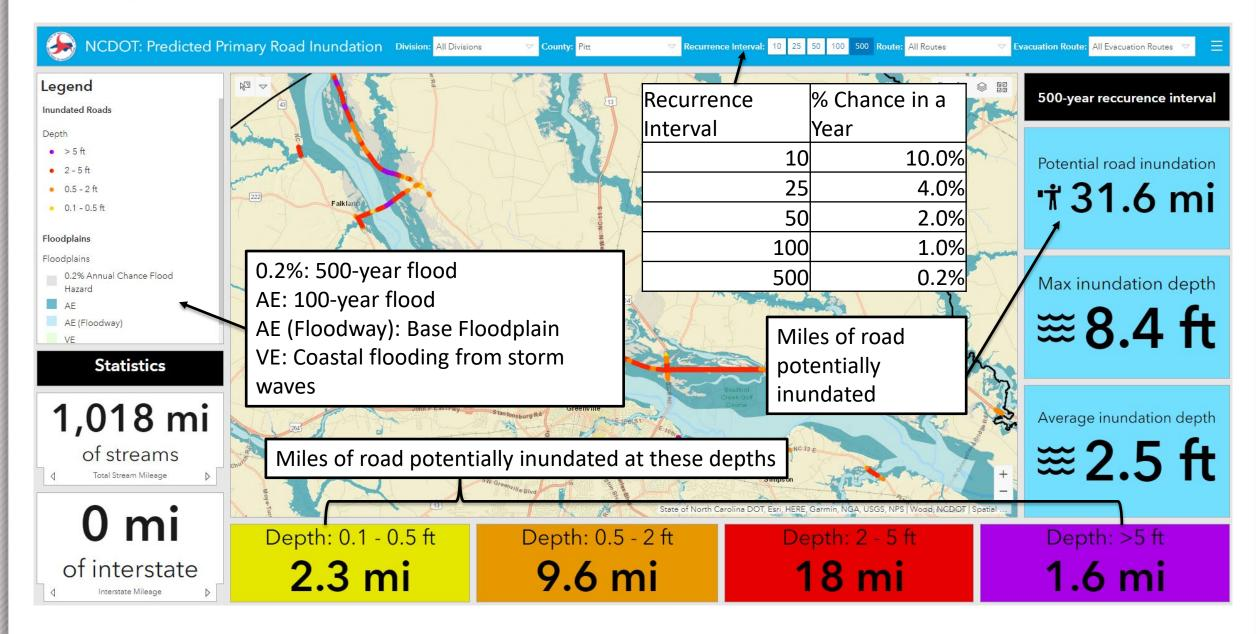
RESILIENCY WITHIN MTP and CTP



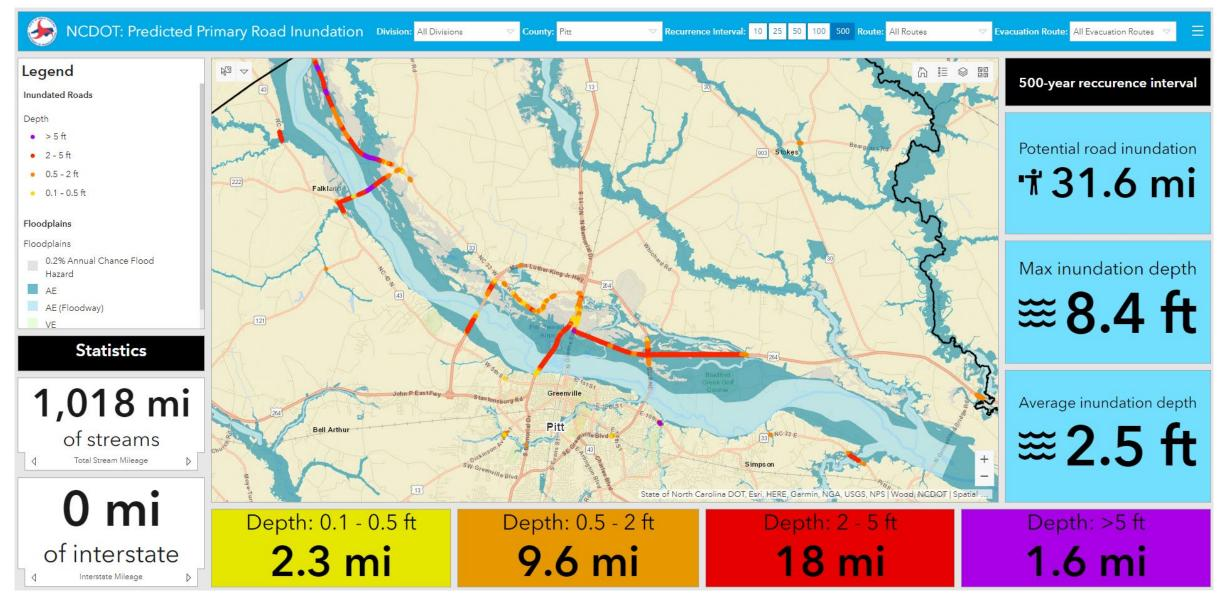
PLAN - Resiliency in MTP Update

- Build on Wilmington MPO approach link Hydrological and Environmental layers; expand use of project ATLAS and CTP layers
- ❖ Determine and describe resiliency-based criteria, considerations and project priorities.
- Identify Performance Measures for resiliency priorities basis for project "burden/benefit" analysis
- Innovate stakeholder and community engagement
- Consider event-based scenario planning

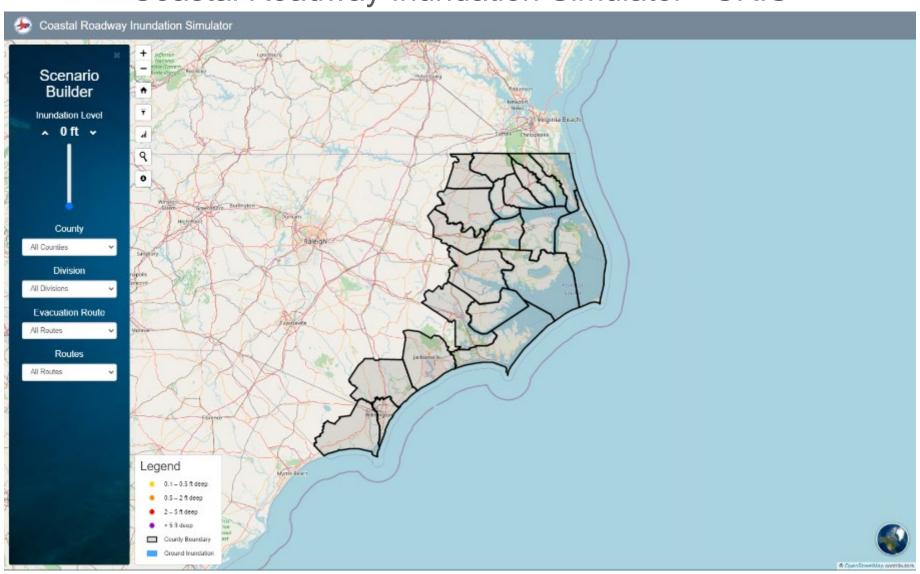




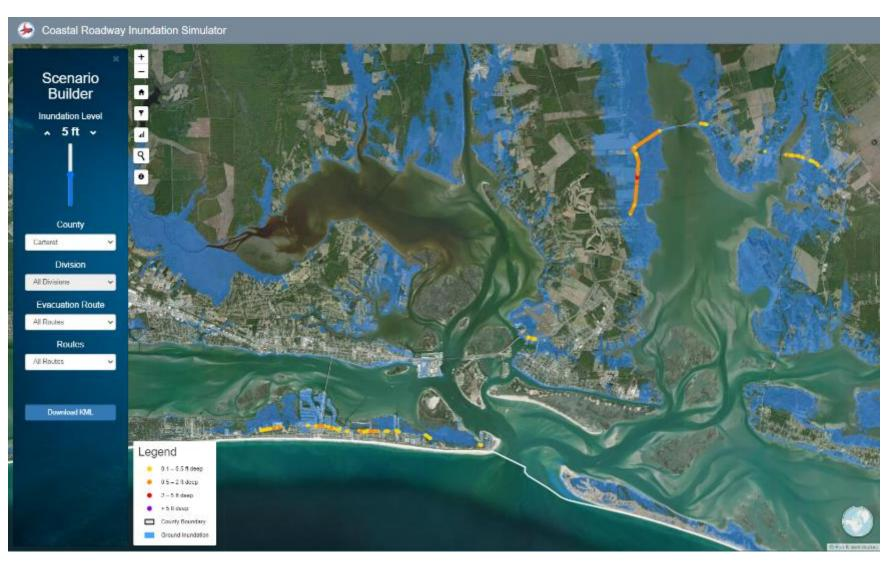
ncdot.gov



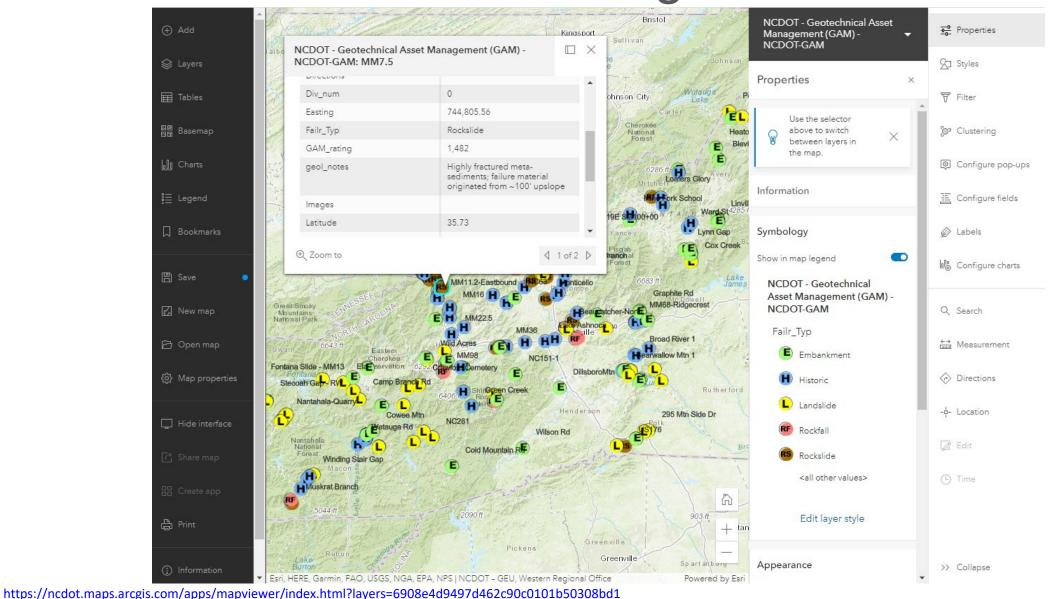
Coastal Roadway Inundation Simulator - CRIS



Coastal Roadway Inundation Simulator - CRIS

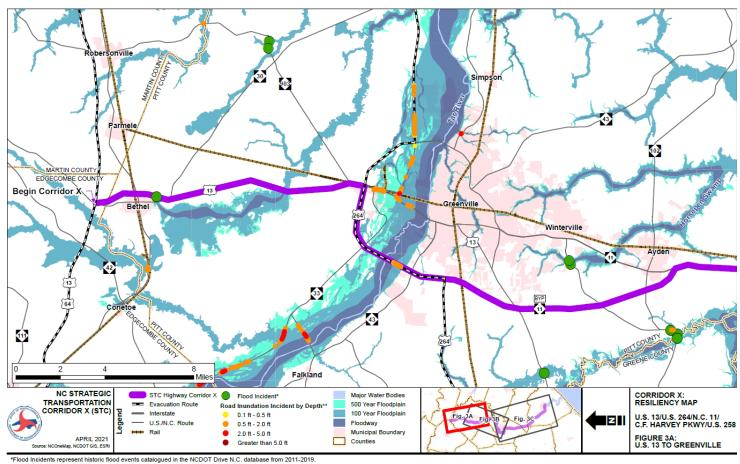


Geotech Asset Management Database



How to Apply Data

- Map the data along with environmental map
- See how flood inundation data affects projects
- Document potential project flood inundation and rockfall/landslide/rockslide
- Make note of roads parallel to facilities that are affected
- For roads that are inundated at certain recurrence intervals, follow provided guidelines



**Road Inundation Incidents are displayed by depth at the 10, 25, 50, and 100-year recurrence intervals for interstates and at the 10, 25, and 50-year recurrence intervals for U.S. and N.C. routes. Depths are displayed for incidents greater than 0.5 feet on all route except for interstates and designated evacuation routes, where depths of all levels are shown. Road Inundation Incidents displayed on this map are those only within 10 miles of the Corridor.

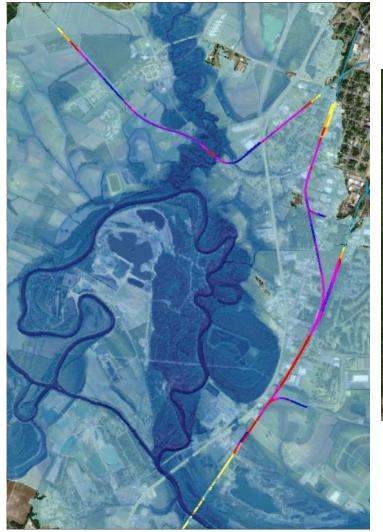
Guidelines for Flood Inundation

- Interstates and future interstates 100-year recurrence interval
- US and NC Routes 50-year recurrence interval
- No data available on secondary roads at this time
- Engineering judgement on inundation depth of roadways
 - More than 0.5ft
 - If roadway is an Evacuation Route then any depth

Ongoing Resilience Projects

- Resilience Strategy Report Annual Update
- USACE Flood Risk Feasibility Studies on Neuse, Tar-Pamlico, and Lumber River Basins
- Finalize Flood Risk Feasibility Studies on I-95/I-40 and US-17/US-258
- Conduct Pilot Vulnerability Assessments on US74, US 70, west I-40, and NC12
- Rail Flood Inundation Mapping
- Resilience Registry of Projects


Rail Project





Making Transportation Resilient Web Site

Making Transportation Resilient



Flooding on I-95 in Robeson County after Hurricane Florence (2018)

The N.C. Department of Transportation, in line with its mission of *connecting people*, *products and places safely and efficiently*, is committed to building a transportation system designed around resilience and the ability to adapt and recover from a wide array of disruptions.

Initiatives & Policies

Logistics + Freight

How a Road Gets Built

Military Connections

N.C. Bridges

NC Moves 2050 Plan

Safety & Mobility

Strategic Transportation Corridors

State Transportation Improvement Program

Statewide Transportation Plan

Transportation Resilience

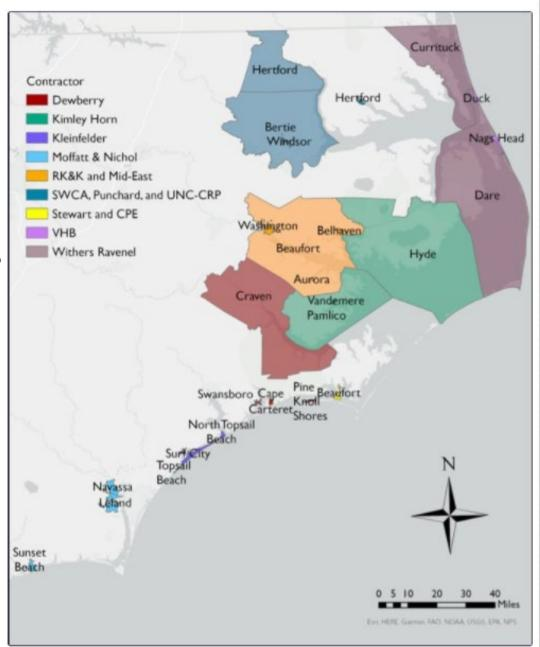
Studies & Reports

Frequently Used Terms

Resilience – Next Steps

- Finalize policy
- Continue the work that's already being done
- Benefit-cost analyses of resilience projects
- Continue internal and external collaborative opportunities
 - NC Division of Coastal Management Technical Support Opportunities for coastal communities







NORTH CAROLINA

Department of Transportation



















Thank you!

resilience@ncdot.gov



RESOLUTION

ADOPTING THE AMENDED 2020 – 2025 METROPOLITAN TRANSPORTATION IMPROVEMENT PROGRAM AND AMENDED 2045 METROPOLITAN TRANSPORTATION PLAN FOR THE BURLINGTON - GRAHAM METROPOLITAN PLANNING ORGANIZATION

and seconded by

for adoption of the

A motion was made by TAC member

meets all the requirements in 23 CFR 450;

through public meetings and document sharing; and

resolution below, and upon being put to a vote was duly adopted on this <u>17th</u> day of <u>August</u> , 2021.
WHEREAS, the Burlington – Graham Metropolitan Planning Organization (BGMPO) Transportation Advisory Committee (TAC) has found that the Metropolitan Planning Organization is conducting transportation planning in a continuous, cooperative, and comprehensive manner; and
WHEREAS, the Metropolitan Transportation Improvement Program (TIP) is a staged multiple year listing of all federally funded transportation projects scheduled for implementation within the Burlington – Graham Urban Area which have been selected from a priority list of projects, and
WHEREAS, the document provides the mechanism for official endorsement of the program of projects by the TAC; and
WHEREAS, projects listed in the TIP are also included in the North Carolina Department of Transportation (NCDOT) State Transportation Improvement Program (STIP) and balanced against anticipated revenues and identified in the STIP; and
WHEREAS, NCDOT has demonstrated fiscal constraint in the 2020 - 2029 STIP adopted on December 4, 2020 and the TIP is a subset of the STIP and by extension therefore demonstrates fiscal constraint; and
WHEREAS, the TIP shall include, to the maximum extent practicable, a description of the anticipated effect of the TIP toward achieving the performance targets identified in the metropolitan transportation plan, linking investment priorities to those performance targets; and
WHEREAS, the BGMPO Metropolitan Transportation Plan (MTP) has a Planning Horizon year of 2045, and

WHEREAS, the public has had the opportunity to review and comment on the amended 2020 – 2025 MTIP

WHEREAS, the BGMPO 2020 - 2025 TIP as amended is a direct subset of the 2045 MTP; and,

Transportation Advisory Committee hereby approves the amended 2020 – 2025 Metropol Transportation Improvement Program and 2045 Metropolitan Transportation Plan.								
CERTIFICATE: The undersigned cert adopted by the voting members of t	ifies that the foregoing is a true and correct copy of a resolution he TAC on August 17, 2021.							
Date	Leonard Williams, Chair Transportation Advisory Committee							
STATE of: North Carolina COUNTY of Alamance								
	tary Public of County, North Carolina do hereby certify that before me on the day of 2021 to affix his signature to the							
Notary Public My Commission expires:								

PROPOSED AMENDMENTS AND MODIFICATIONS

TO TRANSPORTATION PROJECTS IN THE

BURLINGTON - GRAHAM MPO (BGMPO) TRANSPORTATION IMPROVEMENT PROGRAM (TIP)

17-Aug-21

(COST AND SCHEDULES ARE PRELIMINARY AND SUBJECT TO SIGNIFICANT CHANGE AS MORE INFORMATION BECOMES AVAILABLE)

						TIP As Amended A	ugust 2, 2021			
					Committed		Developmental STIP			
ID Number	Facility	City/County	Location	Project Description	(FY	(2020-2025)	(F	Y 2026-2029)		
					PE/ROW	Construction	PE/ROW	Construction	Cost/Funding	
INTERSTATE	-				·			•		
-5954	1-40/85	Alamance/Orange	East of N 54 In Graham to West of Buckhorn Road	Pavement Rehabilitation	Under	Construction	1	1	\$ 11,179,000	
I-5836	1-40/85	Graham	NC 49 to NC 54 Pavement Rehabilitation		Under Construction				\$ 100,000	
I-5956	I-40/85	Alamance/Guilford	East of Rock Creek Dairy Road to West of University Drive						\$ 4,702,000	
		İ		Construct left turn lane and improve Garden Road						
1-6009	I-40/85	Burlington	Huffman Mill Road	Operations			FY 2028	FY 2029	\$ 1,587,000	
I-5711	I-40/85	Mebane	Mebane Oaks Road	Interchange Improvements		FY 2021/2023			\$ 14,443,000	
I-5309	I-40/85	Alamance	Guilford County Line to East of NC 49	Pavement Rehabilitation	Under	Construction			\$ 14,411,000	
I-6059	I-40/85	Mebane	Trollingwood-Hawfields Road	Interchange Improvements			FY 2028	Post STIP	\$ 12,400,000	
I-5958	I-40/85	Mebane	Buckhorn Road to Orange Grove Road	Pavement Rehabilitation			FY 2027	FY 2028	\$ 8,840,000	
HIGHWAY					•		•			
R-5787	Various	Division 7	Division wide	ADA Intersection Upgrades		In Progress			\$ 6,189,000	
U-3110 A/B	New Route	Elon	US 70 to Westbrook	Construct Multilane Facility Part on New Location		Complete			\$ 30,477,000	
U-6011	US 70	Burlington	Huffman Mill Road	Intersection Improvements	FY 2023	FY 2025			\$ 2,700,000	
U-5752	US 70	Burlington	St. Marks Church Road	Intersection Improvements	Under	Construction			\$ 4,278,000	
U-6009	US 70	Burlington	Tarleton Avenue to Fifth Street	Widen and Construct Center Turn Lane			FY 2027	Post STIP	\$ 11,319,000	
U-6183	NC 49	Haw River	Wilkins Road and Bason Road	Intersection Improvements			FY 2027	Post STIP	\$ 2,700,000	
U-6115A	NC 54	Graham	Riverbend Road and Johnson Street	Intersection Improvements			FY 2028	Post STIP	\$ 2,700,000	
U-6115B	NC 54	Graham	I-40/85 Interchange	Upgrade Ramp Intersections			FY 2028	Post STIP	\$ 6,300,000	
U-6115C	NC 54	Graham	Woody Drive	Intersection Improvements			FY 2028	Post STIP	\$ 2,900,000	
U-6115D	NC 54	Graham	Woody Drive and Whittemore Road	Upgrade Pipe Culverts			FY 2028	Post STIP	\$ 1,900,000	
U-6184	NC 54	Burlington	South O'Neal Street	Intersection Improvements			FY 2027	Post STIP	\$ 14,600,000	
U-6010	US 70	Burlington	University Drive	Intersection Improvements and Widening of US 70		FY 2022			\$ 8,400,000	
U-5844	NC 62	Burlington	Ramada Road to Church Street	Widen to Multilanes	FY 2023	FY 2024		FY 2025	\$ 11,400,000	
U-6182	NC 87	Burlington	Flora Avenue	New Traffic Signal/Turn Lanes			FY 2027	Post STIP	\$ 1,300,000	
U-3109A	NC 119	Mebane	I-85 to North to Mrs. White Road	Relocation	Unde	er Construction			\$ 18,195,000	
U-3109B	NC 119	Mebane	North of Mebane Rogers Rd to S. of Mrs. White Road	Relocation		er Construction			\$ 6,435,000	
U-6013	NC 119	Mebane	Trollingwood-Hawfields Road to Lowes Boulevard	Widen to Multilanes	FY 2022	FY 2024		FY 2025	\$ 8,700,000	
U-6214	E. Haggard	Elon	W. Webb at University Drive	Improve Intersection			FY 2027	Post STIP	\$ 13,000,000	
U-5538	New Route	Mebane	Trollingwood-Hawfields Road to Industrial Site	Construct Two-Lane Road	Under	Construction			\$ 3,740,000	
U-6114	NC 62	Burlington	Hatchery Road at Bonnie Lane	New Traffic Signal/Turn Lanes	FY 2025			FY 2027	\$ 15,210,000	
U-6014	Graham-Hopedale Road	Burlington	W. Hanover Road to Morningside Drive	Widen to Multilanes with Bike/Ped Lanes	FY 2023	FY 2024		FY 2026	\$ 19,100,000	
U-6132	N. Main Street	Graham	W. Parker Street	Intersection Improvements		1	FY 2028	Post STIP	\$ 3,000,000	
U-6131	NC 54	Burlington	Maple Avenue	Intersection Improvements	FY 2025			FY 2026	\$ 1,610,000	
U-6017	NC 54	Graham	East Elm Street	Intersection Improvements	FY 2022	FY 2023			\$ 2,780,000	
U-5843	US 70	Burlington	Graham-Hopedale Road	Intersection Improvements	Under	Construction			\$ 7,160,000	
SIGNAL SYSTEM			•	<u> </u>		-				
U-6015	Burlington	Burlington/Graham	Upgrade	Upgrade Signal System	Under	Construction			\$ 9,266,000	
BRIDGE REPLACEMENT					*		•		•	
B-4960	Judge Adams Road	Guilford	Little Alamance Creek	Bridge Replacement	Under	Construction			\$ 3,514,000	
B-6052	Trollingwood Road	Alamance	NCRR/Norfolk Southern Railroad	Bridge Replacement	FY 2024			FY 2026	\$ 3,000,000	
B-5347	Pond Road	Alamance	Alamance Creek	Bridge Replacement	Under	Construction			\$ 1,560,000	
						TIP As Amended A	August 2, 2021			
					Committed		Developmental STIP		+	
ID Number	Facility	City/County	Location	Project Description		(2020-2025)		Y 2026-2029)		
ID Number	1 denity	Only/ County	Location	1 Toject Description						
					PE/ROW	Construction	PE/ROW	Construction	Cost/Funding	
OAFFTY								1		
SAFETY	N-d	District 7	Distriction	To-fat-language at the state of		EV 0001			40 155 000	
HS-2007C	Various	Division 7	Division wide	Safety improvements at various locations in Division 7	Destan	FY 2021	+	1	\$3,455,000	
W-5207	Various	Division 7	Division wide	Safety improvements at various locations in Division 7	Under		+	+	\$ 5,636,000	
N-5707	Various	Division 7	Division wide	Safety improvements at various locations in Division 7	In Progress	E14 000 :			\$ 4,757,000	
W-5807B	Bonne Station Drive	Burlington	St. Marks Church Road/Java	Install Ped Signals and Curb Ramps		FY 2021			\$ 75,000	
R-5787	Various	Division 7	Division wide	Intersection Upgrades for ADA Compliance		FY 21 and FY 22			\$ 2,500,000	
CONGESTION MANAGEM		Tours		Tri o mi i o mi i	Im (0	E1/00 0 :				
C-5600	Various	CMAQ		Air Quality and Congestion Improvements	FY20,21,22	FY20,21,22		1	\$ 30,633,000	
C-5601	Various	CMAQ		Air Quality and Congestion Improvements	FY20,21,22	FY20,21,22	+	1	\$ 4,404,000	
C-5602	Various	CMAQ		Air Quality and Congestion Improvements	FY20 and 22	FY20 and 22			\$ 171,000	
MITIGATION PROJECTS EE-4907	Various	Division 7	Division wide	Project Mitigation		In Progress	_		\$ 18,169,000	

HS-2007C	Various	Division 7	Division wide		Long-Life Pavement Markings		FY 2021		\$ 3,455,000
AVIATION									
AV-5851	Burlington/Alamance Airport	Burlington	Runway		Construct Paved Overrun/Safety Improvements		FY 2022		\$ 2,080,000
AV-5737	Burlington/Alamance Airport	Burlington	Runway 24 Approach Improve	ements	Easements and Construction Clearance	FY 2022			\$ 1,200,000
BICYCLE AND PEDESTR									-
EB-5879	US 70	Burlington	Graham-Hopedale Road to Se		Construct Sidewalk	FY 2022	FY 2022		\$ 94,000
EB-5885	US 70	Burlington	Beaumont Avenue to Graham		Construct Sidewalk		FY 2021		\$ 120,000
EB-5887	NC 49/ NC 54	Graham	W. Pine Street to N. Marshall Street Construct Sidewalk FY 2021 FY 2022			\$ 175,000			
EB-5988	Lee Avenue	Elon	W. Lebanon Avenue to W. Ha	ggard Avenue	Construct Sidewalk	FY 2024/25		FY 2026	\$ 307,000
RANSIT	T	_			I				0.0751.000
G-6187	Statewide				Formula Funding		FY 20:		\$ 3,751,000 \$ 46,000
G-6811B A-6733	ACTA LinkTransit	Alamance Alamance			Funding for Preventive Maintenance Capital Assistance		FY 2020 FY 2020		
D-6322	LinkTransit	Alamance	+		Capital Assistance Capital Assistance	FY2020			\$ 1,235,000 \$ 60,000
G-6812A	LinkTransit	Alamance	+		ADA Services	FY 2020			\$ 211,000
O-6170	LinkTransit	Alamance			Operating Assistance	FY 2020			\$ 3,394,000
P-5162	LinkTransit	Alamance			Planning for Facility Feasibility Study	FY 2020 FY 2020			\$ 95,000
P-5161	LinkTransit	Alamance			Planning for Fixed Route Service Expansion		FY 2		\$ 5,000
O-5220	BGMPO	Orange			Operating Assistance		FY 2	2020	\$ 282,000
D-6151	LinkTransit	Guilford			Operating Assistance		FY 20:	20/21	\$ 4,032,000
D-6142	Statewide	Statewide			Formula Funding		FY 20:		\$ 18,778,000
D-5214	ACTA	Alamance			Operating Assistance		FY 20		\$ 10,060,000
K-6103	ACTA	Alamance		-	Administration		FY 20:		\$ 4,882,000
G-6137B	PART	Alamance	 		Capital		FY 20:		\$ 1,000,000
O-5136	PART	Alamance/Guilford			Operating Assistance		FY 20:		\$ 11,817,000
O-5134	PART	Alamance			Operating Assistance		FY 20:	20/25	\$ 3,806,000
ASSENGER RAIL	Tree :	Inc			Tax and a second				4.000:
-4405	Various	Division 7	+		Private Crossings Safety Troffic Separation Study		In Pro		\$ 10,291,000
C-2007	Various	Division 7	+		Traffic Separation Study		To Be Re		
X-2007	Various	Division 7	+		Highway-Rail Grade Crossing Safety Improvements		To Be Re		
-5807	Various	Division 7			Traffic Separation Study		To Be Re	equested	
-5807	Various	Division 7			Highway-Rail Grade Crossing Safety Improvements		To Be Re	equested	
-5719	Piedmont Corridor	Division 7			Purchase and Refurbish Rail Cars		FY 2022, 2	24 and 25	\$ 212,528,000
EODE	Piedmont Corridor	Alamance	Graham to Haw River		Siding and Curve Realignment		Under Cor	netruction	\$ 11,605,000
-0200	i icamoni comaoi		Granam to haw River		Siding and Curve Realignment	Under Construction			
	Piedmont Corridor	Division 7	Piedmont Corridor Train 74/75		Equipment and Capital Yard Maintenance		In Pro		\$ 8,211,000
P-5205 P-2918 P-2020									
-2918	Piedmont Corridor	Division 7		RESU	Equipment and Capital Yard Maintenance	101	In Pro	gress	\$ 8,211,000
-2918 020 wbs	Piedmont Corridor	Division 7	Piedmont Corridor Train 74/75	RESU	Equipment and Capital Yard Maintenance IRFACING From Description		In Pro	gress To Description	\$ 8,211,000
-2918 020 WBS N/A	Pledmont Corridor Plan Year 2020	Division 7	Piedmont Corridor Train 74/75	County 001-Alamance	Equipment and Capital Yard Maintenance IRFACING From Description SR 1928	S	In Pro	To Description SR 1301	\$ 8,211,000 Length
-2918 020 WBS N/A N/A	Pledmont Corridor Plan Year 2020 2020	Division 7 Rou Friendship-P	Piedmont Corridor Train 74/75 site Name JS 70 Patterson Mill Rd.	County 001-Alamance 001-Alamance	Equipment and Capital Yard Maintenance RFACING From Description SR 1928 NC 62	S	In Pro Description IR 1301 IR 2321	To Description SR 1301 SR 2321	\$ 8,211,000 Length 8.40 4.88
-2918 020 WBS N/A N/A N/A	Plan Year 2020 2020 2020	Division 7 Rou L Friendship-F	Piedmont Corridor Train 74/75 ute Name JS 70 Patterson Mill Rd. chery Rd.	County Ott-Alamance Ott-Alamance Ott-Alamance	Equipment and Capital Yard Maintenance IRFACING From Description SR 1928 NC 62 SR 1154	S	In Pro Description IR 1301 IR 2321 NC 62	To Description SR 1301 SR 2321 NC 62	\$ 8,211,000 Length 8,40 4,88 0,98
-2918 020 wbs N/A N/A N/A N/A N/A	Plan Year 2020 2020 2020 2020	Rou Friendship-P Hatc	Piedmont Corridor Train 74/75 site Name JS 70 Patterson Mill Rd. behry Rd. bekwood Conn.	County 001-Alamance 001-Alamance 001-Alamance 001-Alamance 001-Alamance	Equipment and Capital Yard Maintenance IRFACING From Description SR 1928 NG 62 SR 1154 US 70	S S S	In Pro- Description IR 1301 IR 2321 NC 62 IR 1323	To Description SR 1301 SR 2321 NC 62 SR 1323	\$8,211,000 Length 8.40 4.88 0.98 1.30
020 wss N/A N/A N/A N/A N/A N/A N/A	Plan Year 2020 2020 2020 2020 2020 2020	Rou Friendship-F Hate O'Neal-Ro	Piedmont Corridor Train 74/75 ute Name JS 70 Patterson Mill Rd. shery Rd. sokwood Conn. nd Rd.	County 001-Alamance 001-Alamance 001-Alamance 001-Alamance 001-Alamance 001-Alamance	From Description SR 1928 NC 62 SR 1154 US 70 SR 1149	S S S EN	In Pro Description IR 1301 IR 2321 NG 62 IR 1323 D MAINT	To Description SR 1301 SR 2321 NC 62 SR 1323 END MAINT	Length 8.40 4.88 0.98 1.30 1.70
.2918 	Plan Year	Rou L Friendship-F Hate O'Neal-Ro Po Whi	Piedmont Corridor Train 74/75 ute Name JS 70 Patterson Mill Rd. chery Rd. cokwood Conn. ond Rd. uitsell Dr.	County Ott-Alamance Ott-Alamance Ott-Alamance Ott-Alamance Ott-Alamance Ott-Alamance Ott-Alamance Ott-Alamance	Equipment and Capital Yard Maintenance IRFACING From Description SR 1928 NC 62 SR 1154 US 70 SR 1149 SR 1158	S S S EN EN	In Pro Description IR 1301 IR 2321 NG 62 IR 1323 D MAINT D MAINT	To Description SR 1301 SR 2321 NC 62 SR 1323 END MAINT END MAINT	\$8,211,000 Length 8,40 4,88 0,98 1,30 1,70 0,13
.2918 	Plan Year 2020 2020 2020 2020 2020 2020 2020 20	Rou Friendship-P Hata O'Neal-Ra Po Whi	Piedmont Corridor Train 74/75 ute Name JS 70 Patterson Mill Rd. bekwood Conn. ond Rd. itsell Dr. ge Rd.	County 001-Alamance 001-Alamance 001-Alamance 001-Alamance 001-Alamance 001-Alamance 001-Alamance 001-Alamance	Equipment and Capital Yard Maintenance	S S S S S S S S S S S S S S S S S S S	In Pro. Description IR 1301 IR 2321 NG 62 IR 1323 D MAINT D MAINT IR 1166	To Description SR 1301 SR 2321 NC 62 SR 1323 END MAINT END MAINT SR 1166	Length 8.40 4.88 0.98 1.30 1.70 0.13
-2918 WBS N/A N/A N/A N/A N/A N/A N/A N/	Plan Year 2020 2020 2020 2020 2020 2020 2020 20	Rou Friendship-P Hatc O'Neal-Rc Whi In	Piedmont Corridor Train 74/75 ute Name US 70 Patterson Mill Rd. chery Rd. cockwood Conn. ond Rd. titsell Dr. ge Rd. aw Church St.	County 001-Alamance 001-Alamance 001-Alamance 001-Alamance 001-Alamance 001-Alamance 001-Alamance 001-Alamance 001-Alamance	From Description SR 1928 NC 62 SR 1154 US 70 SR 1149 SR 1158 SR 126 SR 127 SR 1571	S S S EN EN S CUL	In Pro Description IR 1301 IR 2321 IR 2321 IR 323 IN MAINT ID MAINT IR 1166 IN 1-0E-SAC	To Description SR 1301 SR 2321 NC 62 SR 1323 END MAINT END MAINT SR 1166 CUL-DE-SAC	Length 8.40 4.88 0.98 1.30 1.70 0.13 0.14 1.31
-2918 020 WBS N/A N/A N/A N/A N/A N/A N/A N/	Plan Year	Rou L Friendship-F Hate O'Neal-Rc Whi In Altamaha	Piedmont Corridor Train 74/75 site Name JS 70 Patterson Mill Rd. shery Rd. sockwood Conn. sond Rd. sitsell Dr. ge Rd. aw Church St. red Rd.	County Ott-Alamance	Equipment and Capital Yard Maintenance IRFACING From Description SR 1928 NC 62 SR 1154 US 70 SR 1149 SR 1158 SR 1216 SR 1571 SR 2159	S S S S EN EN EN S S CUL	In Pro. Description R 1301 R 2321 NG 62 R 1323 D MAINT D MAINT R 1166 -DE-SAC R 2158	To Description SR 1301 SR 2321 NC 62 SR 1323 END MAINT END MAINT SR 1166 CUL-DE-SAC SR 2158	\$8,211,000 Length 8,40 4,88 0,98 1,30 1,70 0,13 0,14 1,31 0,96
.2918	Plan Year 2020 2020 2020 2020 2020 2020 2020 20	Rou Friendship-F Hata O'Neal-Ra Po Whi In Altamahe Aff	Piedmont Corridor Train 74/78 ute Name JS 70 Patterson Mill Rd. bockwood Conn. ond Rd. tistell Dr. ge Rd. aw Church St. ired Rd. ir Cliff Rd.	County 001-Alamance	Equipment and Capital Yard Maintenance IRFACING From Description SR 1928 NC 62 SR 1154 US 70 SR 1149 SR 1158 SR 1216 SR 1216 SR 1571 SR 2159 SR 2116	S S S EN EN EN S S CUL	In Pro. Description IR 1301 IR 2321 NG 62 IR 1323 D MAINT D MAINT IR 1166DE-SAC IR 2158 NG 87	To Description SR 1301 SR 2321 NC 62 SR 1323 END MAINT END MAINT SR 1166 CUL-DE-SAC SR 2158 NC 87	Length 8.40 4.88 0.98 1.30 1.70 0.13 0.14 1.31 0.96 1.67
020 WBS N/A N/A N/A N/A N/A N/A N/A N/	Plan Year	Rou Friendship-F Hata O'Neal-Ra Po Whi In Altamahe Aff	Piedmont Corridor Train 74/75 site Name JS 70 Patterson Mill Rd. shery Rd. sockwood Conn. sond Rd. sitsell Dr. ge Rd. aw Church St. red Rd.	County Ott-Alamance	Equipment and Capital Yard Maintenance IRFACING From Description SR 1928 NC 62 SR 1154 US 70 SR 1149 SR 1158 SR 1216 SR 1571 SR 2159	S S S EN EN EN S S CUL	In Pro. Description R 1301 R 2321 NG 62 R 1323 D MAINT D MAINT R 1166 -DE-SAC R 2158	To Description SR 1301 SR 2321 NC 62 SR 1323 END MAINT END MAINT SR 1166 CUL-DE-SAC SR 2158	\$8,211,000 Length 8.40 4.88 0.98 1.30 1.70 0.13 0.14 1.31 0.96
2918 WBS N/A N/A N/A N/A N/A N/A N/A N/	Plan Year	Rou L Friendship-F Hato O'Neal-Ro Whi In Altamaha Alfin Ceda	Piedmont Corridor Train 74/75 site Name US 70 Patterson Mill Rd. chery Rd. cokwood Conn. ond Rd. ditsell Dr. ge Rd. aw Church St. red Rd. cr Cliff Rd. J. St. (NC 54)	County 001-Alamance	Equipment and Capital Yard Maintenance IRFACING From Description SR 1928 NC 62 SR 1154 US 70 SR 1149 SR 1158 SR 1216 SR 1571 SR 2159 SR 2116 US 70 (W)	S S S S S S S S S S S S S S S S S S S	In Pro. Description R 1301 R 2321 NG 62 R 1323 D MAINT D MAINT R 1166 -DE-SAC R 2158 NG 87 NC 49	To Description SR 1301 SR 2321 NC 62 SR 1323 END MAINT END MAINT SR 1166 CUL-DE-SAC SR 2158 NC 87 NC 49	\$8,211,000 Length 8.40 4.88 0.98 1.30 1.70 0.13 0.14 1.31 0.96 1.67 2.17
2918 WBS N/A N/A N/A N/A N/A N/A N/A N/	Plan Year 2020 2020 2020 2020 2020 2020 2020 2	Rou Rou Friendship-P Hate O'Neal-Ro Po Whin In Altamahe Alfi Ceda Harden	Piedmont Corridor Train 74/75 site Name JS 70 Patterson Mill Rd. chery Rd. cockwood Conn. ond Rd. itsell Dr. ge Rd. aw Church St. red Rd. ir Cliff Rd. St. (NC 54)	County O11-Alamance 001-Alamance 001-County	Equipment and Capital Yard Maintenance IRFACING From Description SR 1928 NC 62 SR 1154 US 70 SR 1149 SR 1158 SR 1216 SR 1571 SR 2159 SR 2116 US 70 (W) From Description	S S S S S S S S S S S S S S S S S S S	In Pro Description R 1301 R 1301 R 2321 NG 62 R 1323 D MAINT D MAINT M 1166DE-SAC R 2158 NC 87 NG 49 Description	To Description SR 1301 SR 2321 NC 62 SR 1323 END MAINT END MAINT SR 1166 CUL-DE-SAC SR 2158 NC 87 NC 49 To Description	\$8,211,000 Length 8,40 4,88 0,98 1,30 1,70 0,13 0,14 1,31 0,96 1,67 2,17 Length
2918 WBS N/A N/A N/A N/A N/A N/A N/A N/	Plan Year 2020 2020 2020 2020 2020 2020 2020 20	Rou Friendship-P Hata O'Neal-Ro Po Whi In Altamahe Aff Ceda Harden	Piedmont Corridor Train 74/75 ute Name JS 70 Patterson Mill Rd. bokwood Conn. ond Rd. itsell Dr. ge Rd. aw Church St. fred Rd. ird Rd. ird Iff Rd. ist. (NC 54) ute Name NC 62	County 001-Alamance	Equipment and Capital Yard Maintenance	S S S S S S S S S S S S S S S S S S S	In Pro Description IR 1301 IR 2321 IN C 62 IR 1323 D MAINT D MAINT R 1166DE-SAC IR 1700 IR	To Description SR 1301 SR 2321 NC 62 SR 1323 END MAINT END MAINT SR 1166 CUL-DE-SAC SR 2158 NC 87 NC 49 To Description I-40	Length 8.40 4.88 0.98 1.30 1.70 0.13 0.14 1.31 0.96 1.67 2.17 Length
2918 WBS N/A N/A N/A N/A N/A N/A N/A N/	Plan Year 2020 2020 2020 2020 2020 2020 2020 2	Rou L Friendship-F Hatot O'Neal-Ro Whin In Altamaka Alff Ceda Harden Rou N M M N N	Piedmont Corridor Train 74/75 site Name US 70 Patterson Mill Rd. chery Rd. cokwood Conn. ond Rd. itsell Dr. ge Rd. aw Church St. red Rd. r Cliff Rd. St. (NC 54) site Name	County O01-Alamance 001-Alamance	Equipment and Capital Yard Maintenance	S S S S S S S S S S S S S S S S S S S	In Pro. Description R 1301 R 2321 NC 62 R 1323 D MAINT D MAINT R 1166 DE-SAC R 2158 NC 87 NC 49 Description R 2147	To Description SR 1301 SR 2321 NC 62 SR 1323 END MAINT END MAINT SR 1166 CUL-DE-SAC SR 2158 NC 87 NC 49 To Description L-40 SR 2147	\$8,211,000 Length 8.40 4.88 0.98 1.30 1.70 0.13 0.14 1.31 0.96 1.67 2.17 Length 7.05
2918 WBS N/A N/A N/A N/A N/A N/A N/A N/	Plan Year 2020 2020 2020 2020 2020 2020 2020 20	Rou Friendship-P Hate O'Neal-Ro Po Whi In Altamahe Adfit Ceda Harden Rou N Mt. V Antt	Piedmont Corridor Train 74/75 site Name JS 70 Patterson Mill Rd. chery Rd. cockwood Conn. cond Rd. sitsell Dr. ge Rd. sw Church St. red Rd. sr Cliff Rd. St. (NC 54) site Name VC 62 Villen Rd. hony Rd.	County 011-Alamance 001-Alamance	Equipment and Capital Yard Maintenance IRFACING From Description SR 1928 NC 62 SR 1154 US 70 SR 1149 SR 1158 SR 1216 SR 1571 SR 2159 SR 2116 US 70 (W) From Description	S S S S S S S S S S S S S S S S	In Pro Description R 1301 R 1301 R 2321 NG 62 R 1323 D MAINT D MAINT D MAINT E 1166DE-SAC R 2158 NC 87 NG 49 Description I-40 R 2147 R 1148	To Description SR 1301 SR 2321 NC 62 SR 1323 END MAINT END MAINT SR 1166 CUL-DE-SAC SR 2158 NC 87 NC 49 To Description 1-40 SR 2147 SR 1148	\$8,211,000 Length 8,40 4,88 0,98 1,30 1,70 0,13 0,14 1,31 0,96 1,67 2,17 Length 7,05 4,60 0,29
2918 WBS N/A N/A N/A N/A N/A N/A N/A N/	Plan Year 2020 2020 2020 2020 2020 2020 2020 20	Rou L Friendship-F Hatal O'Neal-Ra Po Whi In Altamaha Alf Ceda Harden Rou Mt. V Antt	Piedmont Corridor Train 74/75 ute Name JS 70 Patterson Mill Rd. bockwood Conn. ond Rd. tistell Dr. ge Rd. aw Church St. red Rd. ur Cliff Rd. ust. (NC 54) ute Name NC 62 Willen Rd. hony Rd. hony Rd.	County 001-Alamance	Equipment and Capital Yard Maintenance	S S S S S S S S S S S S	In Pro. Description IR 1301 IR 2321 NC 62 IR 1323 D MAINT D MAINT IR 1166DE-SAC IR 2158 NC 87 NC 49 Description I-40 IR 2147 IR 1148 IR 1148 IR 1148	To Description SR 1301 SR 2321 NC 62 SR 1323 END MAINT END MAINT SR 1166 CUL-DE-SAC SR 2158 NC 87 NC 49 To Description I-40 SR 2147 SR 1148 SR 1144	Length 8.40 4.88 0.98 1.30 1.70 0.13 0.14 1.31 0.96 1.67 2.17 Length 7.05 4.60 0.29 3.05
2918 WBS N/A N/A N/A N/A N/A N/A N/A N/	Plan Year 2020 2020 2020 2020 2020 2020 2020 20	Rou L Friendship-F Hato O'Neal-Ro Whin In Altamaha Aff Ceda Harden Rou Mt. v Antt Antt	Piedmont Corridor Train 74/75 site Name US 70 Patterson Mill Rd. Chery Rd. Cockwood Conn. ond Rd. ditsell Dr. ge Rd. aw Church St. fred Rd. r Cliff Rd. St. (NC 54) site Name VC 62 Willien Rd. hony Rd. hony Rd. hopedale Rd.	County 001-Alamance	Equipment and Capital Yard Maintenance	S S S S S S S S S	In Pro. Description R 1301 R 2321 NC 62 R 1323 D MAINT D MAINT R 1166 DE-SAC R 2158 NC 87 NC 49 Description I-40 R 2147 R 1148 R 1147 NC 54	To Description SR 1301 SR 2321 NC 62 SR 1323 END MAINT END MAINT SR 1166 CUL-DE-SAC SR 2158 NC 87 NC 49 To Description L-40 SR 2147 SR 1148 SR 1147 NC 54	\$8,211,000 Length 8.40 4.88 0.98 1.30 1.70 0.13 0.14 1.31 0.96 1.67 2.17 Length 7.05 4.60 0.29 3.05
2918 WBS N/A N/A N/A N/A N/A N/A N/A N/	Plan Year 2020 2020 2020 2020 2020 2020 2020 20	Rou Friendship-P Hate O'Neal-Ro Po Whin In Altamahe Adfit Ceda Harden N Mt. V Anttt Anttt Graham I Pa	Piedmont Corridor Train 74/75 site Name JS 70 Patterson Mill Rd. Schwood Conn. ond Rd. sitsell Dr. ge Rd. w Church St. red Rd. sr Cliff Rd. St. (NC 54) ste Name VC 62 Willen Rd. hony Rd. hony Rd. Hopedale Rd. rker St.	County 001-Alamance	Equipment and Capital Yard Maintenance IRFACING From Description SR 1928 NC 62 SR 1154 US 70 SR 1149 SR 1158 SR 1216 SR 1571 SR 2159 SR 2116 US 70 (W) From Description	S S S S S S S S S S S S S S S S	In Pro Description RR 1301 RR 2321 NG 62 RR 1323 DMAINT D MAINT D MAINT D MAINT RR 1166DE-SAC RR 2158 NC 87 NC 49 Description 1-40 RR 2147 RR 1148 RR 1147 RR 1148 RR 1147 NC 54 RR 1716	To Description SR 1301 SR 2321 NC 62 SR 1323 END MAINT END MAINT END MAINT SR 1166 CUL-DE-SAC SR 2158 NC 87 NC 49 To Description 1-40 SR 2147 SR 1148 SR 1147 NC 54 SR 1716	Length 8.40 4.88 0.98 1.30 1.70 0.13 0.14 1.31 0.96 1.67 2.17 Length 7.05 4.60 0.29 3.05 2.84
2918 WBS N/A N/A N/A N/A N/A N/A N/A N/	Plan Year 2020 2020 2020 2020 2020 2020 2020 20	Rou Friendship-F Hata O'Neal-Ra Po Whi In Altamahe Alf Ceda Harden Rou Mt. V Antt Antt Graham Pa	Piedmont Corridor Train 74/75 ute Name JS 70 Patterson Mill Rd. bockwood Conn. ond Rd. tistell Dr. ge Rd. aw Church St. red Rd. ut Cliff Rd. ust. (NC 54) ute Name NC 62 Willen Rd. hony Rd. hony Rd. hony Rd. hony Rd. hony Rd. hopedale Rd. utker St. ey Mill Rd.	County 001-Alamance	Equipment and Capital Yard Maintenance	SS	In Pro Description R 1301 R 2321 NC 62 R 1323 D MAINT D MAINT R 1166DE-SAC R 2158 NC 87 NC 49 Description I-40 R 2147 R 1148 R 1147 NC 54 R 1147 NC 54 R 1147 RR 1716 R 1716	To Description SR 1301 SR 2321 NC 62 SR 1323 END MAINT END MAINT SR 1166 CUL-DE-SAC SR 2158 NC 87 NC 49 To Description I-40 SR 2147 SR 1148 SR 1147 NC 54 SR 1716 SR 1716 SR 1716 SR 1716	Length 8.40 4.88 0.98 1.30 1.70 0.13 0.14 1.31 0.96 1.67 2.17 Length 7.05 4.60 0.29 3.05 2.84 1.00 4.31
2918 WBS N/A N/A N/A N/A N/A N/A N/A N/	Plan Year	Rou L Friendship-F Hatot O'Neal-Ro Whin In Altamahe Afri Ceda Harden Rou Mt. V Antt Antt Graham Pa Lindle Timber R	Piedmont Corridor Train 74/75 site Name US 70 Patterson Mill Rd. Chery Rd.	County 001-Alamance	Equipment and Capital Yard Maintenance	S S S S S S S S S S S S S S S S S S S	In Pro Description R 1301 R 1301 R 2321 NC 62 R 1323 D MAINT D MAINT R 1166	To Description SR 1301 SR 2321 NC 62 SR 1323 END MAINT END MAINT SR 1166 CUL-DE-SAC SR 2158 NC 87 NC 49 To Description I-40 SR 2147 SR 1148 SR 1147 NC 54 SR 1147 SR 158 SR 176 SR 1056 GCL	\$8,211,000 Length 8.40 4.88 0.98 1.30 1.70 0.13 0.14 1.31 0.96 1.67 2.17 Length 7.05 4.60 0.29 3.05 2.84 1.000 4.31
2918 WBS N/A N/A N/A N/A N/A N/A N/A N/	Plan Year 2020 2020 2020 2020 2020 2020 2020 20	Rou Friendship-P Hate O'Neal-Re Po Whi In Altamahe Adfit Ceda Harden N Antt Graham I Pa Lindle Timber Re	Piedmont Corridor Train 74/75 site Name JS 70 Patterson Mill Rd. Schwood Conn. Sond Rd. Sitsell Dr. ge Rd. sw Church St. red Rd. sr Cliff Rd. St. (NC 54) site Name VC 62 Villen Rd. hony Rd. hony Rd. hopp Rd. killen Rd.	County 001-Alamance	Equipment and Capital Yard Maintenance IRFACING From Description SR 1928 NC 62 SR 1154 US 70 SR 1149 SR 1158 SR 1216 SR 1571 SR 2159 SR 2116 US 70 (W) From Description	S S S S S S S S S S S S S S S S S S S	In Pro Description RR 1301 RR 1301 RR 2321 NG 62 RR 1323 D MAINT D MAINT D MAINT D MAINT RR 1166DE-SAC RR 2158 NC 87 NC 49 Description 1-40 RR 2147 RR 1148 RR 1147 RR 1148 RR 1147 RR 1148 RR 1147 RR 1148 RR 1147 RR 1530	To Description SR 1301 SR 2321 NC 62 SR 1323 END MAINT END MAINT END MAINT SR 1166 CUL-DE-SAC SR 2158 NC 87 NC 49 To Description 1-40 SR 2147 SR 1148 SR 1147 NC 54 SR 1716 SR 1005 GCL SR 1530	\$8,211,000 Length 8.40 4.88 0.98 1.30 1.70 0.13 0.14 1.31 0.96 1.67 2.17 Length 7.05 4.60 0.29 3.05 2.84 1.00 4.31 2.50
2918 WBS N/A N/A N/A N/A N/A N/A N/A N/	Plan Year 2020 2020 2020 2020 2020 2020 2020 20	Rou Friendship-F Hata O'Neal-Ra Po Whi In Altamahe Aff Ceda Harden Rou Mt. V Antt Graham I Graham I Graham I Fine Ro Po Danieley W	Piedmont Corridor Train 74/75 International Corridor Train 74/75	County 001-Alamance	Equipment and Capital Yard Maintenance IRFACING From Description SR 1928 NC 62 SR 1154 US 70 SR 1154 SR 1158 SR 1158 SR 1216 SR 1571 SR 2159 SR 2116 US 70 (W) From Description GCL SR 2135 NC 62 NC 49 PVMT JOINT NC 49 CCL NC 49 NC 87 SR 1594	S S S S S S S S S S S S S S S S S S S	In Pro. Description IR 1301 IR 2321 INC 62 IR 1323 INC 62 IR 1323 INC 62 IR 1323 INC 62 IR 1323 INC 62 IR 1366 INC 67 IN	To Description SR 1301 SR 2321 NC 62 SR 1323 END MAINT END MAINT END MAINT END MAINT SR 1166 CUL-DE-SAC SR 2158 NC 87 NC 49 To Description 1-40 SR 2147 SR 1148 SR 1147 SR 1148 SR 1147 NC 54 SR 1716 SR 1005 GCL SR 1530 SR 1530	Length 8.40 4.88 0.98 1.30 1.70 0.13 0.14 1.31 0.98 1.67 2.17 Length 7.05 4.60 0.29 3.05 2.84 1.00 4.31 2.50 1.07 1.27
2918 WBS N/A N/A N/A N/A N/A N/A N/A N/	Plan Year	Rou L Friendship-F Hatot O'Neal-Ro Whi In Altamahe Afri Ceda Harden Rou N Antt Antt Antt Antt Antt Antt Graham Pa Lindle Timber R Flo Danieley W	Piedmont Corridor Train 74/75 site Name US 70 Patterson Mill Rd. Chery Mill Rd. Chery Mill Rd. Chery Rd. Chery Mill Rd. Chery	County O01-Alamance 001-Alamance	Equipment and Capital Yard Maintenance	S S S S S S S S S S S S S S S S S S S	In Pro Description R 1301 R 1301 R 2321 NC 62 R 1323 D MAINT D MAINT R 1166	To Description SR 1301 SR 2321 NC 62 SR 1323 END MAINT END MAINT SR 1166 CUL-DE-SAC SR 2158 NC 87 NC 49 To Description I-40 SR 2147 SR 1148 SR 1147 NC 54 SR 1147 SR 158 SR 176 SR 1005 GCL SR 1593 SR 1593	\$ 8,211,000 Length 8.40 4.88 0.98 1.30 1.70 0.13 0.14 1.31 0.96 1.67 2.17 Length 7.05 4.60 0.29 3.05 2.84 1.00 4.31 2.50 1.07 1.27
-2918 WBS N/A N/A N/A N/A N/A N/A N/A N/	Plan Year 2020 2020 2020 2020 2020 2020 2020 20	Rou Friendship-P Hate O'Neal-Rc O'Neal-Rc Whi In Altamahe Adfit Ceda Harden N Mt. V Antt Graham I Pa Lindle Timber R Filo Danieley W Han	Piedmont Corridor Train 74/75 site Name JS 70 Patterson Mill Rd. Schwood Conn. ond Rd. itsell Dr. ge Rd. aw Church St. red Rd. sr Cliff Rd. St. (NC 54) site Name VC 62 Villen Rd. hony Rd. hony Rd. hopp Rd. hopp Rd. kitsell Dr. ge Rd. which itsell Dr. ge Rd. which itse	County 001-Alamance	Equipment and Capital Yard Maintenance IRFACING From Description SR 1928 NC 62 SR 1154 US 70 SR 1149 SR 1158 SR 1216 SR 1571 SR 2159 SR 2116 US 70 (W) From Description GCL SR 2159 SR 2116 US 70 (W) From Description GCL SR 2159 SR 216 SR 217 SR 218 NC 62 NC 49 PVMT JOINT NC 49 CCL NC 49 NC 49 NC 49 SR 1594 SR 1594 SR 1801 NC 49	S S S S S S S S S S S S S S S S S S S	In Pro Description RI 1301 RI 1301 RI 2321 NG 62 RI 1323 D MAINT D MAINT D MAINT TO MAINT NG 1166DE-SAC RI 2158 NC 87 NC 49 Description 1-40 RI 148 RI 147 RI 148 RI 147 RI 148 RI 147 RI 148 RI 147 RI 1530	To Description SR 1301 SR 2321 NC 62 SR 1323 END MAINT END MAINT SR 1166 CUL-DE-SAC SR 2158 NC 87 NC 49 To Description 1-40 SR 2147 SR 1148 SR 1147 NC 54 SR 11716 SR 1005 GCL SR 1593 SR 1716 SR 1936	\$8,211,000 Length 8.40 4.88 0.98 1.30 1.70 0.13 0.14 1.31 0.96 1.67 2.17 Length 7.05 4.60 0.29 3.05 2.84 1.00 4.31 2.50 1.07 1.27 1.78
-2918 WBS N/A N/A N/A N/A N/A N/A N/A N/	Plan Year	Rou Friendship-F Hata O'Neal-Ra Po Whi In Altamahe Alfi Ceda Harden N Mt. V Anttt Graham I Pa Lindle Timber R Flo Danieley W Han St	Piedmont Corridor Train 74/75 Atte Name JS 70 Patterson Mill Rd. Ackwood Conn. And Rd. Ackwood Conn. Ackwood Conn	County 001-Alamance	Equipment and Capital Yard Maintenance	S S S S S S S S S S S S S S S S S S S	In Pro Description IR 1301 IR 2321 INC 62 IR 1323 INC 62 IR 1368 INC 87 INC 87 INC 89 INC 89 INC 87 INC 49 INC 87 INC 49 INC 87 INC 49 INC 87 IN	To Description SR 1301 SR 2321 NC 62 SR 1323 END MAINT END MAINT END MAINT END MAINT OUL-DE-SAC SR 2158 NC 87 NC 49 To Description 1-40 SR 2147 SR 1148 SR 1147 NC 54 SR 1716 SR 1005 GCL SR 1530 SR 1593 SR 1716 SR 1936 SR 1936	\$ 8,211,000 Length 8.40 4.88 0.98 1.30 1.70 0.13 0.14 1.31 1.31 1.31 2.17 Length 7.05 4.60 0.29 3.05 2.84 1.00 4.31 2.50 1.07 1.77 1.78
-2918 WBS N/A N/A N/A N/A N/A N/A N/A N/	Plan Year	Rou Friendship-F Hata O'Neal-Ra Po Whi In Altamahe Alfi Ceda Harden N Mt. V Anttt Graham I Pa Lindle Timber R Flo Danieley W Han St	Piedmont Corridor Train 74/75 site Name JS 70 Patterson Mill Rd. Schwood Conn. ond Rd. itsell Dr. ge Rd. aw Church St. red Rd. sr Cliff Rd. St. (NC 54) site Name VC 62 Villen Rd. hony Rd. hony Rd. hopp Rd. hopp Rd. kitsell Dr. ge Rd. which itsell Dr. ge Rd. which itse	County 001-Alamance	Equipment and Capital Yard Maintenance IRFACING From Description SR 1928 NC 62 SR 1154 US 70 SR 1149 SR 1158 SR 1216 SR 1571 SR 2159 SR 2116 US 70 (W) From Description GCL SR 2159 SR 2116 US 70 (W) From Description GCL SR 2159 SR 216 SR 217 SR 218 NC 62 NC 49 PVMT JOINT NC 49 CCL NC 49 NC 49 NC 49 SR 1594 SR 1594 SR 1801 NC 49	S S S S S S S S S S S S S S S S S S S	In Pro Description R 1301 R 1301 R 2321 NC 62 R 1323 D MAINT D MAINT R 1166 DE-SAC R 2158 NC 87 NC 49 Description L-40 R 2147 R 1148 R 1147 NC 54 R 1147 R 1168 R 1005 GCL R 1530 R 1593 R 1593 R 1716 R 1593 R 1716 R 1936 R 1936 R 1936 R 1936	To Description SR 1301 SR 2321 NC 62 SR 1323 END MAINT END MAINT SR 1166 CUL-DE-SAC SR 2158 NC 87 NC 49 To Description 1-40 SR 2147 SR 1148 SR 1147 NC 54 SR 11716 SR 1005 GCL SR 1593 SR 1716 SR 1936	\$ 8,211,000 Length 8.40 4.88 0.98 1.30 1.70 0.13 0.14 1.31 0.96 1.67 2.17 Length 7.05 4.60 0.29 3.05 2.84 1.00 4.31 2.50 1.07 1.27 1.78 0.48 0.48
-2918 WBS N/A N/A N/A N/A N/A N/A N/A N/	Plan Year	Rou L Friendship-F Hatot O'Neal-Ro Whi In Altamahe Afri Ceda Harden N Mt. V Antt Antt Antt Graham Pa Lindle Timber R Flo Danieley W Han St. Stone S Cee	Piedmont Corridor Train 74/75 Atte Name JS 70 Patterson Mill Rd. Ackwood Conn. And Rd. Ackwood Conn. Ackwood Conn	County 001-Alamance	Equipment and Capital Yard Maintenance	S S S S S S S S S S S S S S S S S S S	In Pro Description IR 1301 IR 2321 INC 62 IR 1323 INC 62 IR 1368 INC 87 INC 87 INC 89 INC 89 INC 87 INC 49 INC 87 INC 49 INC 87 INC 49 INC 87 IN	To Description SR 1301 SR 2321 NC 62 SR 1323 END MAINT END MAINT END MAINT END MAINT OUL-DE-SAC SR 2158 NC 87 NC 49 To Description 1-40 SR 2147 SR 1148 SR 1147 NC 54 SR 1716 SR 1005 GCL SR 1530 SR 1593 SR 1716 SR 1936 SR 1936	\$ 8,211,000 Length 8,40 4,88 0,98 1,30 1,70 0,13 0,14 1,31 0,96 1,67 2,17 Length 7,05 4,60 0,29 3,05 2,84 1,00 4,31 2,50 1,07 1,27 1,78 0,48 2,26
-2918 WBS N/A N/A N/A N/A N/A N/A N/A N/	Plan Year	Rou Friendship-P Hate O'Neal-Re Po Whi In Altamahe Affi Ceda Harden N Ant Graham I Pa Lindle Timber R Filo Danieley W Han Stone S Ce H	Piedmont Corridor Train 74/75 Jis 70 Patterson Mill Rd. Schery Rd. Schwood Conn. Sond Rd. Sits 10 Sits 1	County 001-Alamance	Equipment and Capital Yard Maintenance	S S S S S S S S S S S S S S S S S S S	In Pro Description R 1301 R 1301 R 2321 NC 62 R 1323 D MAINT D MAINT R 1166 DE-SAC R 2158 NC 87 NC 49 Description L-40 R 2147 R 1148 R 1147 NC 54 R 1147 R 1168 R 1005 GCL R 1530 R 1593 R 1593 R 1716 R 1593 R 1716 R 1936 R 1936 R 1936 R 1936	To Description SR 1301 SR 2321 NC 62 SR 1323 END MAINT END MAINT SR 1166 CUL-DE-SAC SR 2158 NC 87 NC 49 To Description I-40 SR 2147 SR 1148 SR 1147 NC 54 SR 1716 SR 1005 GCL SR 1593 SR 1593 SR 1716 SR 1936 SR 1940 OCL	\$ 8,211,000 Length 8,40 4,88 0,98 1,30 1,70 0,13 0,14 1,31 0,96 1,67 2,17 Length 7,05 4,60 0,29 3,05 2,84 1,00 4,31 2,50 1,07 1,27 1,27 1,27 1,27 1,27 1,27 1,27 1,28 0,48 0,37
-2918 WBS N/A N/A N/A N/A N/A N/A N/A N/	Plan Year 2020 2020 2020 2020 2020 2020 2020 20	Rou Friendship-F Hate O'Neal-Ro Per Whi In Altamahe Altamahe Autor Rou N Mt. V Antt Graham I Pa Lindle Timber R Flo Danieley W Han Str Stone S Ce Le Egig Egig Egig Egig Egig Friendship-F Rou Rou N Mt. V Antt Autor Autor Flo Danieley W Han Str Stone S Ce Le Egig Egig Egig Friendship-F Egig Friendship-F Fr	Piedmont Corridor Train 74/75 site Name JS 70 Patterson Mill Rd. Schwood Conn. Sond Rd. Sitsell Dr. ge Rd. sw Church St. red Rd. sr Cliff Rd. St. (NC 54) site Name VC 62 Villen Rd. hony Rd. hony Rd. hopp Rd. killen Rd. st. (Rd. St. (Rd	County 001-Alamance	Equipment and Capital Yard Maintenance IRFACING From Description SR 1928 NC 62 SR 1154 US 70 SR 1149 SR 1158 SR 1216 SR 1216 SR 1571 SR 2159 SR 2116 US 70 (W) From Description GCL SR 2135 NC 62 NC 49 PVMT JOINT NC 49 CCL NC 49 NC 49 NC 67 SR 1594 SR 1801 NC 49 SR 1805 NC 119 US 70	S S S S S S S S S S S S S S S S S S S	In Pro Description RI 1301 RI 1301 RI 2321 NG 62 RI 1323 D MAINT D MAINT D MAINT D MAINT TO MAINT OF SAC RI 1588 NC 87 NC 49 Description I-40 RI 148 RI 147 RI 148 RI 147 RI 148 RI 147 RI 148 RI 147 RI 148 RI 149 RI 1530	To Description SR 1301 SR 2321 NC 62 SR 1323 END MAINT END MAINT SR 1166 CUL-DE-SAC SR 2158 NC 87 NC 49 To Description 1-40 SR 2147 SR 1148 SR 1147 NC 54 SR 1148 SR 1147 NC 54 SR 1705 GCL SR 1590 SR 1590 SR 1590 SR 1590 SR 1593 SR 1716 SR 1936 SR 1936 SR 1940 OCL SR 1962	\$ 8,211,000 Length 8,40 4,88 0,98 1,30 1,70 0,13 0,14 1,31 0,96 1,67 2,17 Length 7,05 4,60 0,29 3,05 2,84 1,00 4,31 2,50 1,07 1,27 1,78 0,48 2,26 0,37 1,63

N/A	2021.00	Silk Hope Liberty Rd.	001-Alamance	RCL	CCL	CCL	0.30
N/A	2021.00	Old Switchboard Rd.	001-Alamance	SR 1003	CCL	CCL	2.33
N/A	2021.00	Holman Mill Rd.	001-Alamance	SR 1004	SR 1005	SR 1005	0.77
N/A	2021.00	Longpine Rd.	001-Alamance	SR 1146	END MAINT.	END MAINT.	0.40
N/A	2021.00	South Mebane St.	001-Alamance	End of Divided	NC 87	NC 87	1.36
N/A	2021.00	Haggard Ave.	001-Alamance	SR 1301	NC 100	NC 100	0.73
N/A	2021.00	Haggard Ave.	001-Alamance	NC 87	SR 1323	SR 1323	1.30

BURLINGTON-GRAHAM URBAN AREA METROPOLITAN PLANNING ORGANIZATION

STIP MODIFICATIONS

* C-4903 - BURLINGTON-GRAHAM URBAN AREA **CABARRUS** CATAWBA **CHATHAM** ORGANIZATION DAVIDSON - GREATER HICKORY METROPOLITAN DAVIF PLANNING ORGANIZATION DURHAM - HIGH POINT URBAN AREA METROPOLITAN **EDGECOMBE** PLANNING ORGANIZATION **FORSYTH** - GREENSBORO URBAN AREA FRANKLIN METROPOLITAN PLANNING ORGANIZATION **GASTON** - GASTON CLEVELAND LINCOLN URBAN **GRANVILLE** AREA METROPOLITAN PLANNING **GUILFORD ORGANIZATION**

HAYWOOD ORGANIZATION
- WINSTON-SALEM URBAN AREA

JOHNSTON METROPOLITAN PLANNING ORGANIZATION

LINCOLN - CABARRUS-ROWAN URBAN AREA

MECKLENBURG METROPOLITAN PLANNING ORGANIZATION

NASH - DURHAM-CHAPEL HILL-CARRBORO
ORANGE METROPOLITAN PLANNING ORGANIZATION

PERSON - CAPITAL AREA METROPOLITAN PLANNING ROWAN ORGANIZATION

 CHARLOTTE REGIONAL TRANSPORTATION PLANNING ORGANIZATION

WAKE
PROJ.CATEGORY
- LAND OF SKY RURAL PLANNING
ORGANIZATION

SWAIN

UNION

EXEMPT

- NORTHWEST PIEDMONT RURAL PLANNING

ORGANIZATION

- SOUTHWESTERN RURAL PLANNING

ORGANIZATION

- UPPER COASTAL PLAIN RURAL PLANNING

ORGANIZATION

- TRIANGLE AREA RURAL PLANNING

ORGANIZATION

ADD IMPLEMENTATION IN FY 22 NOT PREVIOUSLY PROGRAMMED, AT THE REQUEST OF THE TRANSPORTATION PLANNING DIVISION.

IMPLEMENTATION FY 2022 - \$578,000 (CMAQ) FY 2022 - \$282,000 (S)

\$860.000

Thursday, August 5, 2021

⁻ BURLINGTON-GRAHAM URBAN AREA
METROPOLITAN PLANNING ORGANIZATION
- ROCKY MOUNT METROPOLITAN PLANNING
ORGANIZATION
ORGANIZ

^{*} INDICATES FEDERAL AMENDMENT

BURLINGTON-GRAHAM URBAN AREA METROPOLITAN PLANNING ORGANIZATION

STIP MODIFICATIONS

- ROCKY RIVER RURAL PLANNING ORGANIZATION
- KERR TAR RURAL PLANNING ORGANIZATION

EB-5879	- BURLINGTON-GRAHAM URBAN AREA	US 70 (NORTH CHURCH STREET), SR 1716 (GRAHAM-	RIGHT-OF-WAY	FY 2022 -	\$22,000	(TA5200)
ALAMANCE	METROPOLITAN PLANNING ORGANIZATION	HOPEDALE ROAD) TO SR 1719 (SELLARS MILL ROAD)		FY 2022 -	\$6,000	(L)
PROJ.CATEGORY		IN BURLINGTON. CONSTRUCT SIDEWALK.	CONSTRUCTION	FY 2022 -	\$53,000	(TA5200)
DIVISION		TO ALLOW ADDITIONAL TIME FOR PLANNING AND		FY 2022 -	\$13,000	(L)
		DESIGN, DELAY RIGHT-OF-WAY FROM FY 21 TO FY 22			\$94,000	
		AND CONSTRUCTION FROM FY 21 TO FY 22.				

BURLINGTON-GRAHAM URBAN AREA METROPOLITAN PLANNING ORGANIZATION

		STIP MODIFICATIONS			
P-5719C ALAMANCE CABARRUS DAVIDSON DURHAM GUILFORD MECKLENBURG ORANGE ROWAN WAKE PROJ.CATEGORY REGIONAL	 CABARRUS-ROWAN URBAN AREA METROPOLITAN PLANNING ORGANIZATION BURLINGTON-GRAHAM URBAN AREA METROPOLITAN PLANNING ORGANIZATION DURHAM-CHAPEL HILL-CARRBORO METROPOLITAN PLANNING ORGANIZATION CHARLOTTE REGIONAL TRANSPORTATION PLANNING ORGANIZATION GREENSBORO URBAN AREA METROPOLITAN PLANNING ORGANIZATION HIGH POINT URBAN AREA METROPOLITAN PLANNING ORGANIZATION CAPITAL AREA METROPOLITAN PLANNING ORGANIZATION 	NCRR, ACQUIRE AND REFURBISH 8 RAIL CARS. <u>TO ALLOW ADDITIONAL TIME FOR PLANNING AND DESIGN, DELAY CONSTRUCTION FROM FY 21 TO FY 22.</u>	CONSTRUCTION	FY 2022 - \$156,888,000 (FY 2024 - \$27,820,000 (FY 2025 - \$27,820,000 (\$212,528,000	T)

^{*} INDICATES FEDERAL AMENDMENT

STATEWIDE PROJECT STIP ADDITIONS * TM-0036 - STATEWIDE PROJECT STATEWIDE, 5310 STATE ADMINISTRATIVE FUNDS. ADMINISTRATIVE FY 2022 - \$567,000 (5310) STATEWIDE \$567.000 ADD PROJECT IN FY 2022 AT THE REQUEST OF THE INTEGRATED MOBILITY DIVISION. NEW PROJECT PROJ.CATEGORY **PUBLIC TRANS** DEVELOPED FOR FEDERAL FUNDING AWARD. * TU-0008 - STATEWIDE PROJECT NCDOT, NCSU (ITRE) WILL PROVIDE TECHNICAL PLANNING FY 2022 -\$118,000 (S) ASSISTANCE TO THE INTEGRATED MOBILITY DIVISION **STATEWIDE** FY 2022 -\$470.000 (5311) PROJ.CATEGORY AND SUBRECIPIENTS. \$588,000 PUBLIC TRANS ADD PROJECT IN FY 2022 AT THE REQUEST OF THE INTEGRATED MOBILITY DIVISION. NEW PROJECT DEVELOPED FOR FEDERAL FUNDING AWARD. * TU-0009 - STATEWIDE PROJECT NCDOT, NCSU (ITRE) WILL USE THE FUNDS TO PI ANNING FY 2022 -\$765,000 (RTAP) PROVIDE TRAINING/PROFESSIONAL DEVELOPMENT STATEWIDE \$765,000 RELATED TO DELIVERY OF ADA TRAINING TO TRANSIT PROJ.CATEGORY

PROFESSIONALS.

<u>ADD PROJECT IN FY 2022 AT THE REQUEST OF THE INTEGRATED MOBILITY DIVISION. NEW PROJECT DEVELOPED FOR FEDERAL FUNDING AWARD.</u>

STIP MODIFICATIONS

* C-5702D - STATEWIDE PROJECT VARIOUS STATEWIDE PROJ.CATEGORY ADVANCE EXEMPT AWARE

VARIOUS, NORTH CAROLINA CLEAN ENERGY TECHNOLOGY CENTER. CONDUCT A CLEAN-FUEL ADVANCED TECHNOLOGY OUTREACH AND AWARENESS PROGRAM IN ALL CMAQ-ELIGIBLE COUNTIES.

ADD NEW PROJECT BREAK AT THE REQUEST OF THE TRANSPORTATION PLANNING DIVISION.

IMPLEMENTATION FY 2022 - \$1,210,000 (CMAQ) FY 2022 - \$303,000 (L)

\$1.513.000

PUBLIC TRANS

^{*} INDICATES FEDERAL AMENDMENT

STATEWIDE PROJECT

		STIP MODIFICATIONS				
* C-5702E STATEWIDE PROJ.CATEGORY EXEMPT	- STATEWIDE PROJECT	VARIOUS, NORTH CAROLINA CLEAN ENERGY TECHNOLOGY CENTER. EMISSIONS-REDUCING SUBAWARDS IN ALL CMAQ-ELIGIBLE COUNTIES. ADD NEW PROJECT BREAK AT THE REQUEST OF THE TRANSPORTATION PLANNING DIVISION.	IMPLEMENTATION	FY 2022 - FY 2022 -		,
* TO-0003 STATEWIDE PROJ.CATEGORY PUBLIC TRANS	- STATEWIDE PROJECT	STATEWIDE, HUMAN TRAFFICKING AWARENESS AND PUBLIC SAFETY INITIATIVE DISCRETIONARY GRANT AWARDED BY FTA. GRANT WILL ALLOW FOR STATEWIDE TRAINING AND IMPLEMENTATION OF A TRAINING PROGRAM FOR TRANSIT EMPLOYEES ACROSS THE STATE ON HOW TO RECOGNIZE AND RESPOND TO THE SIGNS OF HUMAN TRAFFICKING. THE DEPARTMENT ALSO WILL DEVELOP HUMAN TRAFFICKING AWARENESS EDUCATIONAL MATERIALS TO BE POSTED ON TRANSIT VEHICLES AND STATIONS. MODIFY FUNDING IN FY 21 AT THE REQUEST OF THE INTEGRATED MOBILITY DIVISION.	ADMINISTRATIVE	FY 2021 - FY 2021 -	* /	,

Thursday, August 5, 2021

^{*} INDICATES FEDERAL AMENDMENT

TRIANGLE AREA RURAL PLANNING ORGANIZATION

STIP MODIFICATIONS

* C-4903 - BURLINGTON-GRAHAM URBAN AREA **CABARRUS** CATAWBA **CHATHAM** ORGANIZATION DAVIDSON - GREATER HICKORY METROPOLITAN DAVIF PLANNING ORGANIZATION DURHAM - HIGH POINT URBAN AREA METROPOLITAN **EDGECOMBE** PLANNING ORGANIZATION **FORSYTH** - GREENSBORO URBAN AREA FRANKLIN **GASTON** - GASTON CLEVELAND LINCOLN URBAN **GRANVILLE GUILFORD**

METROPOLITAN PLANNING ORGANIZATION AREA METROPOLITAN PLANNING **ORGANIZATION**

HAYWOOD - WINSTON-SALEM URBAN AREA IREDELL METROPOLITAN PLANNING ORGANIZATION **JOHNSTON**

PERSON

ROWAN

SWAIN

UNION

WAKE

EXEMPT

PROJ.CATEGORY

LINCOLN - CABARRUS-ROWAN URBAN AREA

METROPOLITAN PLANNING ORGANIZATION **MECKLENBURG**

NASH - DURHAM-CHAPEL HILL-CARRBORO ORANGE

METROPOLITAN PLANNING ORGANIZATION - CAPITAL AREA METROPOLITAN PLANNING

ORGANIZATION

- CHARLOTTE REGIONAL TRANSPORTATION PLANNING ORGANIZATION

- LAND OF SKY RURAL PLANNING

ORGANIZATION

- NORTHWEST PIEDMONT RURAL PLANNING

ORGANIZATION

- SOUTHWESTERN RURAL PLANNING

ORGANIZATION

- UPPER COASTAL PLAIN RURAL PLANNING

ORGANIZATION

- TRIANGLE AREA RURAL PLANNING

ORGANIZATION

NORTH CAROLINA DEPARTMENT OF ENVIRONMENT METROPOLITAN PLANNING ORGANIZATION AND NATURAL RESOURCES. NORTH CAROLINA AIR - ROCKY MOUNT METROPOLITAN PLANNING AWARENESS OUTREACH PROGRAM TO PROVIDE EDUCATION AND PRODUCE DAILY AIR QUALITY FORECAST

> ADD IMPLEMENTATION IN FY 22 NOT PREVIOUSLY PROGRAMMED. AT THE REQUEST OF THE TRANSPORTATION PLANNING DIVISION.

IMPLEMENTATION FY 2022 -\$578,000 (CMAQ) \$282,000 (S) FY 2022 -

\$860,000

Thursday, August 5, 2021 97

^{*} INDICATES FEDERAL AMENDMENT

UPPER COASTAL PLAIN RURAL PLANNING ORGANIZATION

		STIP MODIFICATIONS
* C-4903 CABARRUS CATAWBA CHATHAM DAVIDSON DAVIE DURHAM EDGECOMBE FORSYTH FRANKLIN GASTON GRANVILLE GUILFORD HAYWOOD IREDELL JOHNSTON LINCOLN MECKLENBURG NASH ORANGE PERSON ROWAN SWAIN UNION WAKE PROJ.CATEGORY EXEMPT	 BURLINGTON-GRAHAM URBAN AREA METROPOLITAN PLANNING ORGANIZATION ROCKY MOUNT METROPOLITAN PLANNING ORGANIZATION GREATER HICKORY METROPOLITAN PLANNING ORGANIZATION HIGH POINT URBAN AREA METROPOLITAN PLANNING ORGANIZATION GREENSBORO URBAN AREA METROPOLITAN PLANNING ORGANIZATION GASTON CLEVELAND LINCOLN URBAN AREA METROPOLITAN PLANNING ORGANIZATION WINSTON-SALEM URBAN AREA METROPOLITAN PLANNING ORGANIZATION CABARRUS-ROWAN URBAN AREA METROPOLITAN PLANNING ORGANIZATION DURHAM-CHAPEL HILL-CARRBORO METROPOLITAN PLANNING ORGANIZATION CAPITAL AREA METROPOLITAN PLANNING ORGANIZATION CHARLOTTE REGIONAL TRANSPORTATION PLANNING ORGANIZATION LAND OF SKY RURAL PLANNING ORGANIZATION NORTHWEST PIEDMONT RURAL PLANNING ORGANIZATION NORTHWEST PIEDMONT RURAL PLANNING ORGANIZATION SOUTHWESTERN RURAL PLANNING ORGANIZATION UPPER COASTAL PLAIN RURAL PLANNING ORGANIZATION UPPER COASTAL PLAIN RURAL PLANNING ORGANIZATION TRIANGLE AREA RURAL PLANNING 	NORTH CAROLINA DEPARTMENT OF ENVIRONMENT AND NATURAL RESOURCES, NORTH CAROLINA AIR AWARENESS OUTREACH PROGRAM TO PROVIDE EDUCATION AND PRODUCE DAILY AIR QUALITY FORECAST. ADD IMPLEMENTATION IN FY 22 NOT PREVIOUSLY PROGRAMMED, AT THE REQUEST OF THE TRANSPORTATION PLANNING DIVISION.

IMPLEMENTATION FY 2022 - \$578,000 (CMAQ) FY 2022 - \$282,000 (S)

\$860,000

ORGANIZATION

Thursday, August 5, 2021 101

^{*} INDICATES FEDERAL AMENDMENT

NCDOT PROJECTS LOCATED IN BGUMPO - UNDER DEVELOPMENT

TIP/WBS#	Description	Let/Start Date	Completion Date	Cost	Status	Project Lead
SS-4907BQ 44757.1.1 44757.2.1 44757.3.1	Intersection improvements (All Way Stop) at SR 1005 (Greensboro-Chapel Hill Road) at SR 2369 (Sylvan School Road) and SR 2371 (Pleasant Hill Road) in Snow Camp .	5/1/21	Jun. 2021	\$22,500 R/W \$153,000 CON	4-way stop installation and flasher completed 4/17/18, utility relocations complete, widening delayed to Spring 2022	Derek Dixon
48798	Installation of crosswalks and pedestrian signals and update curb ramps at the intersection of US 70 (South Church Street and Edgewood Avenue (non-system) in Burlington .		Jul. 2022	\$150,394	Construction Pending	Dawn McPherson Derek Dixon
47786 SM-5707B 47903.2.1	SR 2126/2128 (Old Hillsborough Rd) south of Mebane . Improvements include addition of left and right turn lanes, radii widening, signal installation, resurfacing, and pavement underway - 100 right of entry, U pending - Cons		Design complete, ROW acquisition underway - 100% complete with right of entry, Utility relocations pending - Construction to begin after utility relocations	Chad Reimakoski Derek Dixon		
SS-6007Y 49709.1.1 49709.3.1	Intersection improvements (all-way stop and overhead flasher) at intersection of SR 1005 (Greensboro Chapel Hill Road) at SR 1004 (Snow Camp Road) in Snow Camp . 1/3/2022 \$29,700 Planning and design activities underway		Dawn McPherson			
U-6010 47145.1.1 47145.2.1 47145.3.1	Intersection improvements at US 70 (South Church Street) and SR 1226/SR 1311 (University Drive) in Burlington	4/19/22	FY 2024	\$8,400,000	Planning and design activities underway, ROW acquisition underway	Brian Ketner
SS-6007A 48886.1.1 48886.3.1	All-Way Stop installation with overhead flashers, and rumble strips installation at NC 49 and SR 1005 (West Greensboro Chapel Hill Road).	Jun. 2021	Oct. 2021	\$61,200	Funds approved and released 9/11/19 - Construction began 7/28/2021	Dawn Mcpherson
3-5728 45684.1.1 45684.2.1 45684.3.1	Replace Bridge #112 over Reedy Fork Creek on NC87 in Ossipee	11/16/21	FY2024	\$6,200,000	Planning and design activities complete - ROW underway	Kevin Fischer

Page 1 BGUMPO Aug 2021

NCDOT PROJECTS LOCATED IN BGUMPO - UNDER DEVELOPMENT

TIP/WBS#	Description	Let/Start Date	Completion Cost		Status	Project Lead
SS-6007G 49117.1.1 49117.3.1	Installation of overhead flasher on NC 49 at SR 1130 (Friendship Patterson Mill Road) south of Burlington .	Jun. 2022	Nov. 2022	\$9,900	Funds approved 3/5/20 and released 6/23/20 - Overhead flasher installed - Final Inspection Completed 5/28/2021	Dawn McPherson
W-5807B 48952.1.3 48952.2.3 48952.3.3	Installation of ADA curb ramps and pedestrian accessible signals on SR 1301 (Boone Station Drive) at SR 1301 (St. Marks Church Road) and Boone Station Drive (non-system) at Glidewell Road/Tiki Lane (non-system) in Burlington	5/30/21			PE funds scheduled to be released 2/2/21 - Construction Underway	Dawn McPherson Chad Reimakoski
U-6017 47162.1.1 47162.2.1 47162.3.1	Intersection improvements at NC 54 (East Harden St.) and NC 49 (East Elm St.) in Graham	2/16/23	FY2025 \$2,500	\$2,500,000 Planning and design activities underway		Rob Weisz
U-5844 50234.1.1 50234.2.1 50234.3.1	Construct multi-lanes on NC62 from SR 1430 (Ramada Road) to US 70 (South Church Street) in Burlington	11/21/23	FY2026	\$9,000,000	Planning and design activities underway	Rob Weisz
U-6013 47158.1.4 47158.2.4 47158.3.4	Widen NC 119 to multi-lanes from SR 1981 (Trollingwood-Hawfields Rd)/ SR 2126 (Old Hillsborough Rd) to Lowes Blvd (non-system) in Mebane .	12/19/23	FY 2026	\$5,200,000	Planning and design activities underway	Rob Weisz
U-6014 47159.1.1 47159.2.1 47159.3.1	Widen SR 1716 (Graham-Hopedale Rd) to multi-lanes with Bicycle/Pedestrian accommodations from SR 1720 (West Hanover Rd) to Morningside Drive in Burlington	5/21/24	FY 2026	\$11,300,000	Planning and design activities underway, Includes EB-5882	Rob Weisz
U-6011 47146.1.1 47146.2.1 47146.3.1	Intersection improvements at US 70 (South Church Street) and SR 1158 (Huffman Mill Rd) in Burlington	8/20/24	FY2026	\$2,400,000	Planning and design activities underway	Brian Ketner
B-6052 48709.1.1 48709.2.1 48709.3.1	Replace bridge 68 over NCRR / Norfolk Southern Railroad on SR 1928 (Trollingwood Road) in Haw River	1/20/26	FY2027	\$2,500,000	PE funding approved 5/6/19	Kevin Fischer

BGUMPO Aug 2021

NCDOT PROJECTS LOCATED IN BGUMPO - UNDER DEVELOPMENT

TIP/WBS #	Description	Let/Start Date	Completion Date	Cost	Status	Project Lead	
I-6009 47962.1.1 47962.2.1 47962.3.1	Interchange improvements at I-40/I-85 and SR 1158 (Huffman Mill Road). Construct additional right turn lane on I-40 WB Ramp and improve operations at SR 1308 (Garden Road) intersection in Burlington	6/27/29	FY2031	\$936,000	PE funding approved 6/5/18	Brian Ketner	
U-6009 47144.1.1 47144.2.1 47144.3.1	Widen and construct center turn lane on US70 (West Church St) from Tarleton Ave. to Fifth Street in Burlington	1/1/40	FY2040	\$6,337,000	Planning and design activities on hold	Rob Weisz	
I-6059 48689.1.1 48689.2.1 48689.3.1	Interchange improvements at I-40/I-85 and SR 1981 (Trollingwood-Hawfields Road) in Mebane	1/1/40	FY2040	\$12,400,000	PE funding scheduled for 12/4/24	Laura Sutton	

BGUMPO Aug 2021

North Carolina Department of Transportation

Active Projects Under Construction - Alamance Co.

Contract Number	TIP Number	Location Description	Contractor Name	Resident Engineer	Contract Bid Amount	Availability Date	Completion Date	Work Start Date	Estimated Completion Date	Progress Schedule Percent	_
C203676	B-5239		DANE CONSTRUCTION INC	Howell, Bobby J	\$4,786,122.27	3/15/2018	3/29/2020	3/15/2018	4/15/2021	100.00	99.57
C203844	U-3109A	NC-119 RELOCATION FROM I-40/85 TO SR-1921 (MEBANE ROGERS RD/ STAGE COACH RD).	THALLE CONSTRUCTION CO., INC.	Howell, Bobby J	\$45,389,069.36	6/26/2017	1/28/2021	8/3/2017	12/31/2021	100.00	81.15
C204106	U-3109B	NC-119 RELOCATION NORTH OF SR-1921 (MEBANE ROGERS RD) TO SOUTH OF SR-1918 (MRS WHITE RD).	THALLE CONSTRUCTION CO., INC.	Howell, Bobby J	\$8,151,660.80	8/27/2018	11/28/2020	10/4/2018	11/15/2021	100.00	76.85
C204111	U-6015	BURLINGTON - GRAHAM SIGNAL SYSTEM	ALS OF NORTH CAROLINA LLC	Howell, Bobby J	\$7,938,392.20	10/29/2018	8/15/2021	2/11/2019	11/2/2021	81.02	66.07
C204603	I-5711	,	ZACHRY CONSTRUCTION CORPORATION	Howell, Bobby J	\$12,865,732.71	4/26/2021	1/11/2024	4/26/2021	1/11/2024	6.00	7.55
C204626		RESURFACE 1 SECTION OF NC 87, 1 SECTION OF NC 49 AND 21 SECTIONS OF SECONDARY ROADS	FSC II LLC DBA FRED SMITH COMPANY	Lorenz, PE, Kris	\$4,639,570.37	6/3/2021	11/1/2022	6/28/2021			
DG00407		REPLACE BRIDGE #444 ON SR 1768 (HUGHES MILL ROAD) OVER JORDAN CREEK	SMITH-ROWE, LLC	Howell, Bobby J	\$620,550.15	6/3/2021	8/31/2022				
DG00426		,	RILEY PAVING INC	Lorenz, PE, Kris	\$3,463,032.95	7/9/2018	11/1/2019	2/25/2020	1/1/2021	100.00	90.92
DG00489			CAROLINA ROAD SOLUTIONS LLC	Howell, Bobby J	\$444,745.69	4/1/2021	10/30/2021	5/3/2021	10/30/2021	100.00	88.12
DG00507		AST RETREATMENT OF 48 SECONDARY ROADS IN ALAMANCE COUNTY AND ONE SECONDARY ROAD IN ORANGE COUNTY	WHITEHURST PAVING CO., INC	Hayes, PE, Meredith D	\$1,042,639.12	7/1/2021	6/30/2022	7/6/2021	6/30/2022	72.00	67.50
DG00511		REPLACE BRIDGE #173 ON SR 1149 (HUFFMAN MILL	R.E. BURNS & SONS CO., INC.	Snell, PE, William H	\$2,106,851.45	5/3/2021	10/25/2022	5/3/2021	10/25/2022	28.00	25.02
DG00521		REPLACE BRIDGE #164 ON SR 1113 (KIMESVILLE	FSC II LLC DBA FRED SMITH COMPANY	Hayes, PE, Meredith D	\$1,418,242.53	6/21/2021	11/18/2021	6/21/2018	11/18/2021	18.00	5.47
DG00523		REPLACE BRIDGE #128 ON SR 2369 (SYLVAN ROAD)	FSC II LLC DBA FRED SMITH COMPANY	Hayes, PE, Meredith D	\$963,820.60	5/24/2021	8/22/2021	6/10/2021	8/22/2021	27.00	18.21



A New Look

There are many variables to **Connecting Communities** within the Triad. The **PART**iculars is our monthly newsletter that gives us an opportunity to check in, connect, and share the latest news about PART and our PARTnerships. As we work hard to provide great commuter services, stay "in-the-know" with The **PART**iculars.

PART Riders Enjoy New Comfort and Style

PART welcomes a new addition to our fleet family! **Our New Flyer Xcelsior**, 40-foot buses are packed with innovative style and increased comfort, providing our valued commuters with an enhanced riding experience. PART purchased a total of 10 new buses. In March 2021, we received six buses that went into operation in May. In June 2021, we received four additional buses; service is scheduled to begin in August. Here are some of the amenities:

- Seating accommodations are for 38 and can hold up to 52 passengers
- Passenger windows can open and close on the upper transom
- Installation of boarding camera above driver's headspace
- Enhanced 'talking bus' features, announcing stop arrivals
- Driver Safety partitions
- Rear route signage

The Diamond Dropbox Fare Boxes are a big change! These new fare boxes are the beginning of a full transition from our old GFI Fare boxes. By using Umo and the Diamond Fare Boxes, we're making it easier for commuters to ride. The total cost for the new additions to PART's fleet was roughly \$4.9 million with 80% FTA grant funds and 20% local funds.









Driver Shortages Bring On Temporary Suspension of Service

Due to driver shortages, PART was forced to make the hard choice to temporarily suspend PART Express Route 9 – Davidson County Greensboro Express and Route 10 – Randolph County Express. This decision went into effect Monday, July 12, 2021, and will remain in effect until we can ensure runs will not be missed due to lack of personnel. These decisions are never easy as we know they affect our valued passengers. We fully recognize this means the passengers will have to find alternative transportation until more drivers are hired, and we can consistently provide service.

Our contractor, National Express, has been challenged with seeking new driver talent, but they are taking aggressive steps to fill the void. They have recently increased driver wages, launched an intensive recruiting campaign, and will be holding on-site career events every Wednesday, beginning August 11, 2021. PART will be evaluating our circumstances daily and looking to re-establish service early this fall.

Route Changes

It's that time of year! Over the past several years, the fall has introduced service changes for PART Express; the same holds true during August 2021. With the reopening of UNC, PART is bringing back our full **Route 4 Greensboro to Chapel Hill and Route 4 – Alamance Burlington Express** service with a few minor modifications. These changes will enable employees, patients, and students, to have greater opportunities to get back and forth between Chapel Hill and other areas across our region.

There are also two minor bus stop changes that will take place on **Route 24 – Burgess/Regional Road** to service customers in more convenient locations including improved access to Truist (formally BB&T).

Visit www.partnc.org/routechanges for more information on the changes, beginning on August 2, 2021.

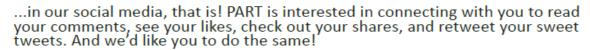
Did You Know?



Keeping you safe is our number one priority! Because PART receives Federal Funding, we are required to participate in the Federal Transit Administration Drug & Alcohol Program. All employees are required to conduct pre-employment drug testing and post-accident drug and alcohol testing.

In addition to these regulations, all employees working in safety-sensitive positions such as driving, maintenance workers, and even our ticket agents, must participate in a random drug and alcohol testing program. When testing is necessary, the tests are conducted at Certified Collection and Testing Facilities to ensure the tests and methods used are accurate, and in compliance with the regulations. Drug and alcohol testing is just one critical component used to ensure all employees, passengers, and the public are as safe as possible as they travel throughout the Piedmont Triad region.

It's Time to Get Engaged...





A Special Note of Thanks to Our Partners

As with most agencies, PART has been directly impacted due to COVID-19. Our main local funding source comes from rental car proceeds. The shutting down of businesses, restrictions on travel, and changes in workforce, meant PART began last fiscal year 57% below "normal" levels. Although this fiscal year has seen some improvement, we are still looking at a 23% decrease.

Special recognition and thanks to our PARTner agencies including our local cities and Metropolitan Planning Organizations (MPOs), for providing much needed Federal Transit Administration Cares Act, Coronavirus Response and Relief Supplemental Appropriations Act, and American Rescue Plan funds. These dollars have supported PART Express service and additional safety measures we've implemented, since March 2020.

CHALK TALK

At PART, we love hearing from our commuters

"I take PART public transit, so my commute is spent relaxing, instead of fighting traffic. I can focus on myself more and relax on the way home if it's been a stressfúl day. I can also reád and learn something new." ~ Miguel F.

It's a wise choice to ride with PART!

Why ride?

Less time behind the wheel = less stress Get a few extras steps in Check up on your emails!









www.PARTNC.org 336.883.7278 contactus@partnc.org